### Bountiful Plat A Reconnaissance Level Survey 2004

### **Bountiful, Davis County, Utah**



Final Report
September 1, 2004

Prepared by Korral Broschinsky Preservation Documentation Resource Reconnaissance Level Survey Bountiful, Utah — Plat A Research Design, 2004

### Reconnaissance Level Survey Bountiful, Utah — Plat A

Research Design, January 2004

#### Survey Objectives:

The main objective of this Reconnaissance Level Survey is to evaluate the survey area as a potential historic district to be listed on the National Register of Historic Places. The Utah State Historic Preservation Office (SHPO) and the Bountiful Historic Commission agree that the survey area may be eligible for the National Register, however the data available from previous surveys conducted in 1986 and 1987 do not accurately represent the current eligibility of the area. Additional objectives of the survey are as follows:

- > To update the current database by reevaluating all previously surveyed properties to determine current condition, contributing/non-contributing status, and eligibility for the National Register of Historic Places.
- > To conduct a standard survey of all properties within the survey boundaries, especially those which may have attained eligibility within the past twenty years, and non-historic infill properties not included in the previous survey.
- > To provide digital photographic documentation of all resources within the area.
- > To assist the community in developing preservation programs to such as Main Street revitalization, planning and zoning, and preservation/rehabilitation incentives.
- > To serve as a starting point for additional survey work in the city.

#### Survey Boundaries:

According to the recommendations of the Bountiful Historic Commission and the SHPO, the survey area will be within the boundaries of the city's first plat, known as Plat A. The boundary streets are 400 North, 400 East, 500 South and 200 West. Properties on both sides of the boundary streets will be surveyed. The boundaries of the survey area represent the most logical boundaries of a potential historic district. The Plat A area retains the distinctive pattern of street and block development from the pioneer-era that does not extend beyond the perimeter streets. The survey area has remained the city's historic center despite the pressures of tremendous growth on all sides, especially during the last half of the twentieth century. The survey area contains an eclectic mix of historic residential, commercial and institutional buildings concentrated and juxtaposed in a manner not found in other parts of the city. The map produced by this survey will include all buildings, whether contributing or non-contributing, as well as indicate the preferred boundaries of a potential historic district. The map will be Auto-CAD generated and made available on disk as well as paper. A base map and aerial photographs of the area will be provided by Bountiful City.

#### **Building Types and Materials:**

The existing data from the previous surveys conducted in 1986-1987 was made available to the surveyor. According to the data, there are 469 buildings within the survey area. This total number is fairly accurate, but it should be noted there are several buildings in the database have duplicate records. Also, a number of buildings have been constructed in the survey area since the 1980s and are not included on in the database. The data indicates that 232 building are currently eligible for the National Register, which represents 49 percent of the total. However, the database lists over 70 of buildings in the survey area built in the early 1950s and therefore evaluated as out of period in the original survey. It is anticipated that the ratio of contributing to non-contributing will rise as the more recent historic buildings are evaluated.

Ninety-two percent of the buildings are residential, primarily single-family dwellings. Eight percent are from the pioneer era. Eighteen percent are from the Victorian period. Thirty-four percent of residences are bungalows. Another eighteen percent have been classified as period cottages, but a number of these are actually from the World War II period and need to reevaluated using new type and style codes developed by the SHPO. It is anticipated that the post-war housing will add more around sixty residences to the list of eligible housing stock. Brick is the primary building material for residences, but there are also substantial numbers of frame houses, as well as a small, but significant number of houses built from stone. There are only a few outbuildings, other than early garages, that have survived. One residence, the Emily Green House at 206 N. 100 East, has been individually listed on the National Register.

The commercial buildings are concentrated along Main and Center Streets, and represent many different period of development, but the contributing buildings are primarily brick commercial-style blocks built between 1890 and 1920. There are four contributing institution buildings scattered through the survey area. The Bountiful Tabernacle at Main and Center Street is individually listed on the National Register. This survey may find a few commercial and institutional buildings that represent the recent past and have attained eligibility in the past twenty years.

### Outline History of Bountiful:

A comprehensive timeline of the city is provided in the book. *The City Bountiful*, by Leslie T. Foy. The timeline is not reproduced here. Information from the book was combined with the statistical data to outline the following tentative contextual periods, which may be altered according to the final results of this survey:

#### Early Settlement Period, 1848-1868

The economy of the Early Settlement Period was primary family farming, but there were some early industries such as lumber and gristmills, sugar production, and textiles. Approximately four percent of contributing resources date from this period. These buildings will include both wood and stone, and perhaps some early brick. Though the current data does not list any adobe buildings in the area, a closer examination may find examples incorporated into remodeled residences.

#### Agriculture, Railroad and Commerce Period, 1869-1891

The railroad had a big impact on the economy of Bountiful. Agricultural production and mercantilism increased. This period will include approximately seventeen percent of contributing buildings. These will include mostly Victorian-era residences and several commercial buildings. The primary material for this period is brick.

#### **Incorporation and City Improvement Period, 1892-1925**

The period that followed the city's incorporation represents the transition from rural to urban development. Many amenities were established during in this three-decade period. This period represents the largest number of contributing resources at around thirty-nine percent. This period will include late Victorian-era residences and the city's numerous bungalows. Brick will continue to be the primary building material. This period includes the apex of development on Main Street. Most of the important amenities such as electricity, water, and transportation lines were obtained during this period.

#### Community Development and the Rise of the Automobile Period, 1926-1945

Approximately twenty-nine percent of contributing resources will come from this period, which marks a change in the economic and social history of the community based on spreading development and the proliferation of the automobile. The period cottage is the most popular house type in the late 1920s and 1930s. Compact World War II-era cottages replace the period cottage by the early 1940s. Commercial buildings change from pedestrian-oriented to automobile-oriented, and the resources of the period represent the change from independent community to part of the greater Salt Lake metropolis.

#### Post-War Expansion Period, 1946-1957

During this period, the community became more suburban in character. The construction of the freeway system changes the relationship of downtown to the rest of city. Post-war cottages and early ranch houses are used to infill lots in the historic city center. It is anticipated that the remaining contributing resources will come from this period.

#### Selected Resources:

Architectural Survey Data for Bountiful. Report generated by the Utah State Office of Historic Preservation, December 2003.

Bountiful Cemetery Records.

Bountiful (Utah) Centennial History. 1992

Bountiful Utah Reconnaissance Survey Research Report, 1986. Prepared by Cooper/Roberts Architects. Available at the Utah State Historic Preservation Office.

Carter, Thomas and Peter Goss. *Utah's Historic Architecture*, 1847-1940: A Guide. Salt Lake City, Utah: University of Utah Press, 1988.

Daughters of Utah Pioneers, *East of Antelope Island*. Salt Lake City, Utah: Daughters of Utah Pioneers, Publishers Press, 1948.

Davis County Clipper.

Davis County: Land of Peace, Beauty and a Quality Life. Davis County School

Foy, Leslie T. *The City Bountiful: Utah's Second Settlement from Pioneers to Present.*Bountiful, Utah: Horizon Publications, 1975.

Haacke, Helen Brough. History of Bountiful First Ward Relief Society, 1857-1961.

Gabbott, Mabel Jones. *A Tabernacle in the Land Bountiful*. [Utah: Bountiful Area Centennial Committee, 1992].

Jenson, Andrew. Encyclopedic History of the Church of Jesus Christ of Latter-day Saints. Salt Lake City, Utah: Deseret News Printing Company.

Leonard, Glen M. A History of Davis County. Salt Lake City, Utah: Utah State Historical Society and Davis County Commission, 1999.

[Map of Plat A indicating the location of early pioneer homesteads.] Available from the Bountiful Historic Commission.

#### Selected Resources:

Pioneers and Prominent Men of Utah. Sons of Utah Pioneers, 1935.

Pioneer Women of Faith and Fortitude. Daughter of Utah Pioneers, 1998.

Plat Maps & Title Abstracts. Available at the Davis County Recorder's Office.

Sanborn Fire Insurance Maps, Bountiful, 1917 and 1930. Available at the Utah State Historical Society Information Center.

Tax Cards. Available at the Davis County Assessor's Office.

United States Census, Bountiful Precincts, 1850—1930.

*Utah History Encyclopedia*, Allan Kent Powell, ed. Salt Lake City, Utah: University of Utah Press, 1994.

Utah State Gazetteers, 1874 — 1937.

#### Research Design prepared by



#### KORRAL BROSCHINSKY

Preservation Documentation Resource
P.D. BDX 58766

SALT LAKE CITY, UTAH 84158-D766
(8D1) 581-1497
email: k.broschinsky@worldnet.att.net

# Bountiful Plat A Reconnaissance Level Survey 2004

### **Bountiful, Davis County, Utah**



Final Report
September 1, 2004

Prepared by
Korral Broschinsky
Preservation Documentation Resource

#### Survey Objectives:

The main objective of this Reconnaissance Level Survey as stated in the Research Design was to evaluate the survey area as a potential historic district to be listed on the National Register of Historic Places. The Utah State Historic Preservation Office (SHPO) and the Bountiful Historic Commission agreed that the survey area may be eligible for the National Register, however the data available from previous surveys conducted in 1986 and 1987 did not accurately represent the current eligibility of the area. Additional objectives of the survey were as follows:

- > To update the current database by reevaluating all previously surveyed properties to determine current condition, contributing/non-contributing status, and eligibility for the National Register of Historic Places.
- > To conduct a standard survey of all properties within the survey boundaries, especially those which may have attained eligibility within the past twenty years, and non-historic infill properties not included in the previous survey.
- > To provide digital photographic documentation of all resources within the area.
- > To assist the community in developing preservation programs to such as Main Street revitalization, planning and zoning, and preservation/rehabilitation incentives.
- > To serve as a starting point for additional survey work in the city.

#### Survey Boundaries:

According to the recommendations of the Bountiful Historic Commission and the SHPO, the survey area was within the boundaries of the city's first plat, known as Plat A. The boundary streets are 400 North, 400 East, 500 South and 200 West. Properties on both sides of the boundary streets were surveyed. The boundaries of the survey area represented the most logical boundaries of a potential historic district. The Plat A area retains the distinctive pattern of street and block development from the pioneer-era that does not extend beyond the perimeter streets. The survey area has remained the city's historic center despite the pressures of tremendous growth on all sides, especially during the last half of the twentieth century. The survey area contains an eclectic mix of historic residential, commercial and institutional buildings concentrated and juxtaposed in a manner not found in other parts of the city. The surveyor noted that the area within the area boundaries had distinct cycles and phases of development that corresponded to Bountiful City's historic growth both within and without the survey area.

#### Survey Methodology:

This survey followed the standard operating procedures for Reconnaissance Level Survey as defined the Utah SHPO; however a few deviations in methodology and product were made from the standard RLS techniques used in the past. This survey was conducted as a pilot program for the purposes of evaluating the relatively new technology of digital photography for Reconnaissance Level Surveys. The surveyor used a Canon Digital Rebel digital camera to record the photographs on Compact Flash memory cards. The image files were downloaded and later renamed using the property address. The photographs were printed twelve to a sheet (color laser printout on high-gloss photopaper) in a format directly corresponding to an edited Microsoft Word version of the database printout pages. The digital photographs were burned onto full-size CD-R disks and provided to the SHPO and the Bountiful Historic Preservation Commission. The map produced by this survey included all buildings, whether contributing or noncontributing, as well as indicate the preferred boundaries of a potential historic district. A base map and aerial photographs of the area were provided by Bountiful City.

Each property was evaluated for age, type, style, materials, height, outbuildings, and National Register of Historic Places eligibility. Properties were evaluated for eligibility using criteria guidelines and designations established by the Utah SHPO. The designations are as follows:

- A Eligible/Significant: built within the historic period and retains integrity; excellent example of style or type; unaltered or only minor alterations or additions; individually eligible for the National Register for architectural significance; also, buildings of known historical significance.
- B Eligible: built within the historic period and retains integrity; good example of type or style, but not as well-preserved or well-executed as "A" buildings; more substantial alterations or additions than "A"; eligible for National Register as part of a potential historic district or primarily for historical, rather than architectural reasons. [Additions do not detract and alterations may be reversible].
- C Ineligible: built during the historic period but has had major alterations or additions; no longer retains integrity. [May still be have important local significance].
- D Out-of-period: constructed outside the historic period.

The existing data from the previous surveys conducted in 1986-1987 was made available to the surveyor. The previous data included 469 records for primary buildings in the survey area. During the survey, the data was found to be inaccurate and incomplete. There were a high number of duplicate records, mostly for buildings, which had some previous General File or Intensive Level research. Many records had estimated addresses that could not be linked to existing buildings. When the surveyor could determine the buildings had been demolished, the evaluation status was changed to X (demolished). Erroneous addresses were marked U (undetermined) in the status field. Two buildings, the Emily Green House at 206 North 100 East and the Bountiful Tabernacle at 55 South Main Street (address on file Main and Center Streets) were individually listed on the National Register of Historic Places prior to the survey.

#### Survey Findings:

The Bountiful Plat A Reconnaissance Level Survey documented a total of 886 primary buildings and other resources. The total includes two buildings (one contributing and one non-contributing) demolished after the commencement of the survey and 58 previously demolished historic buildings. Of the 826 extant primary resources, 517 (62 percent) contribute to the historic character of the Plat A area. This amount includes 168 resources (20 percent) designated as *A* meaning eligible/significant, and 349 resources (42 percent) designated as *B* meaning eligible/contributing. Of the remaining 309 resources (37 percent) are non-contributing. This includes 100 (12 percent) *C* resources (altered historic buildings) and 209 (25 percent) *D* out-of-period buildings. Ninety-one percent of contributing buildings are residential. A statistical summary of the survey data for contributing buildings appears in Appendix B.

#### Findings by Contextual Period:

#### Early Settlement Period, 1848-1868

The settlement of Bountiful began with the family of Perrigrine Sessions, who brought a herd of 300 cattle to the area on September 27, 1847, approximately two months after members of the Church of Jesus Christ of Latter-day Saints (LDS or Mormon Church) entered the Salt Lake Valley. In March 1848, the herd was given up so the Sessions and five other families could begin farming. Within a few years, dozens of new families established farmsteads in the area. In 1849, a saw mill and a log schoolhouse were constructed. Three years later a public building was built for school, church and socials. The first families lived in wagon boxes, tents, or crude dugouts. Log cabins were the first semi-permanent dwellings. The only surviving log cabin in the survey area from this period is the Willey Cabin, which was renovated and moved to the Bountiful City Park in 1992.

The settlement of loosely scattered farmsteads was named Bountiful on February 27, 1855, just after the established of road districts (1853), a post office (1854), and the first town site survey (1854). Prior to this time the families were scattered throughout the area currently known as Bountiful, Centerville and Woods Cross. The boundaries of the first town site, known as Plat A, encompassed the area designated for the Bountiful Fort. Based on past models of Mormon town planning, it was believed that the community's social, cultural and educational development would be better served by concentrating the residences within the town site with farming in the outlying acreage. The fortified town

would also provide protection from the perceived threat of Native Americans, who had previously used the land for hunting and camping.

The fort wall was designed as a dirt embankment along the Plat A boundary streets: 200 West, 400 North, 400 East and 500 South. It was only partially completed and eventually demolished by 1900. The settlers were advised to move into the fortified city and lots were sold for \$5.00 to \$25.00 per lot. Of the 150 families living in Bountiful in 1855, only 36 had built homes inside the fort. The families were closely tied to Salt Lake City and the greater community through dirt roads, the Pony Express (1860) and the Desert Telegraph (1867). The dedication of the Bountiful Tabernacle on March 13, 1863, was an impressive two-day event, which brought many visitors to the community.

The settlement-period homes were constructed of log, adobe, and stone. The log cabins were temporary and either demolished or used for outbuildings. Several adobe houses have survived, but most all difficult to identify because of stucco and other alterations. There is a high possibility that more in-depth research may identify early adobe (and possibly log) buildings as portions of enlarged or altered buildings in the survey area. Besides the Bountiful Tabernacle, the survey identified only four buildings which used adobe construction. Built in the 1860s, the house at 269 E. 200 North, has classical symmetry and simple ornamentation such as a dentilated cornice and Greek Revival returns. Similar details are also found on the few early stone houses, most are built of random rubble. The Willey home at 415 N. 200 West, built in 1898, is a well-preserved early example. No extant commercial or institutional buildings from this period were identified. The Daniel Carter stone barn, a recently renovated circa 1850s building at 299 N. 200 West, was the only settlement outbuilding identified by the survey.

#### Agriculture, Railroad and Commerce Period, 1869-1891

The coming of the railroad to Utah in 1869 had a tremendous impact on the economy of the settlement, especially within the survey area. Agricultural production and mercantilism increased, and the economy diversified. The number of families within the fort boundaries quadrupled. The community added numerous amenities: Utah Central Railroad (1870), Bliss Hall (first Protestant church-1872), three LDS wards were formed (1877), telephone service (1883), People's Opera House and Mercantile Company (1891). The Main Street commercial business district began to take shape during this period. Numerous stately residences were built at the prominent corner lots of the town site. The first immigrants to arrive by train were the family of Jacob Gierisch, which marks the end of the settlement period.

Approximately ten percent of contributing buildings identified in this survey were constructed during this period, but historic sources suggest the original number was much

greater considering a high number of buildings from this period were subsequently demolished. The majority of buildings from this period are residential with a handful of commercial and institutional examples. Many of the homes are similar to those built in the previous period with a high number of stone examples. The Holbrook home at 105 N. 100 East, built in 1869, is a classical-styled house constructed of random fieldstone. There are several comparable homes in the survey area. By the 1870s, fired brick was commonly available and became the material of choice. Just one block north of the Holbrook home is the Stoker home at 205 N. 100 East. This residence, built in 1875, is one of the earliest surviving brick homes in Bountiful. It features a symmetrical façade and dentilated cornice returns with a slightly later rear wing addition. There are several good examples of early brick houses from this period. Some have been covered in stucco, but most have exposed brick. During this period, the Victorian style became popular. The National Register-listed Emily Green house, built in 1887, is an unusual example (early brick foursquare with Victorian ornamentation), while the house at 145 S. 200 East is a more typical Victorian cross-wing cottage. Frames houses from this period, which have not been altered, are rare. The McDuff house at 253 S. 200 East is a small frame example built around 1880.

The few surviving commercial and institutional buildings from the period vary in type, style and material. Most of the historic commercial buildings were on Main Street and were demolished or altered. One extant example is the Lewis Hotel & Saloon at 206 N. Main, a brick two-part block, built circa 1890). Most institutional buildings were also replaced. Two surviving examples include the Bountiful Tabernacle (adobe & brick, 1863) and Bliss Hall (stone, altered, built circa 1872). Several granaries and smokehouses (all brick) associated with houses of the period were noted in the survey.

#### **Incorporation and City Improvement Period, 1892-1925**

The period that followed the city's incorporation represents the transition from rural to urban development. The City of Bountiful was incorporated on December 28, 1892. Three years later, mainly because of disputes over water rights, the communities of West Bountiful and Wood Cross broke away from Bountiful. In the years that followed, the city's early amenities were concentrated on the Plat A town site and the adjacent neighborhoods. The Incorporation and City Improvement Period was a time of civic firsts: newspaper (1902), electric power (1896), walkways (1897), public watering trough (1898), library (1900), electric streetcar (1900), telephone exchange (1903), water system and plumbing (1906-1907), streetlights (1908), sidewalks (1909-1914), fire department (1911), paved streets (1918), bus line (1920), and city dump (1922). The population of the city doubled in the period.

This period represents a large number of contributing resources at around twenty-four

percent. This period includes late Victorian-era residences and numerous bungalows. Brick was the primary building material. This period includes the apex of historic development on Main Street, and despite recent demolitions, several brick commercial blocks remain to represent the period. Two LDS meetinghouses and the historic Stoker school were built during this period. There are numerous contributing outbuilding, mostly frame garages, from this period.

#### Community Development and the Rise of the Automobile Period, 1926-1945

Approximately twenty-nine percent of contributing resources are from this period, which marks a change in the economic and social history of the community based on spreading development and the proliferation of the automobile. Commercial buildings change from pedestrian-oriented to automobile-oriented, and the resources of the period represent the change from independent community to part of the greater Salt Lake metropolis. The first stop signs were installed on Bountiful streets in 1928. The period cottage is the most popular house type in the late 1920s and 1930s, and rivaled the number of bungalows in the previous period, which is unusual in Utah. Compact World War II-era cottages replaced the period cottage by the early 1940s. Within the Plat A area, homes from this period appear as infill between the pioneer and Victorian era homes.

Despite the depression years, Bountiful's Main Street appears to have experienced a building boom period during the 1930s. Several good example of brick commercial blocks, such as Bountiful Music at 365 N. Main Street, date from this period. This type of 1930s-boom is unusual for towns of Bountiful's size, and is probably due the strong economic ties between Bountiful and Salt Lake in the 1930s.

#### Post-War Expansion Period, 1946-1960

As anticipated, the ratio of contributing to non-contributing was higher with the reevaluation of numerous buildings from the 1950s. Thirty-three percent of contributing buildings were constructed during this period. The community became more suburban in character, as Bountiful was part of the post World War II boom that took place around the greater Salt Lake metropolis area. The construction of the freeway system changes the relationship of downtown to the rest of city. Post-war cottages and early ranch houses completed the infill of lots in the historic city center. In many cases, particularly at the east edge of the survey area, showcase ranch houses were built on the corner lots formerly occupied by nineteenth-century farmhouses. It appears that within the historic downtown, many residents were building homes similar to those in the subdivisions rapidly appearing along Bountiful's foothills. As in the previous period, there are numerous associated garages.

Bountiful's commercial district experienced a second boom during this period. There are numerous example of late 1950s and early 1960s commercial buildings. The Bountiful Community Church at 100 N. 400 East, built in 1954 and expanded in 1961, is a notable institutional building of the period.

#### Recommendations:

#### **Historic District Recommendations**

This survey recommends that Bountiful considered both a National Register Historic District nomination for the Plat A area and a Multiple Property Nomination for the rest of the city. It is clear that there are many historic resources not in the Plat A boundaries that could benefit from a Multiple Property treatment for the entire community. Multiple property documentation would also provide a good contextual foundation for the evaluation of the city's numerous post-war housing developments, which have only recently become eligible for the National Register.

The Plat A area is a good candidate for a historic district nomination, although the surveyor would recommend altering the survey boundaries along the district to exclude large portions of newer commercial development (e.g. 200 West and 500 South). Although the ratio of contributing is slightly low at 62 percent, there are several compelling arguments to be made for a historic district:

- 1. The Plat A grid-iron street development is intact and differs from any of the surrounding areas.
- 2. Plat A includes a high concentration of nineteenth-century residences, which are well-preserved and display a high degree of artisanship (particularly in stone masonry).
- 3. The potential district has a wide range of historic resources from settlement dwellings to high-end ranch houses. It represents a strong approximate thirty-year cycle of development (peculiar to Bountiful) that begins in the 1860s has continued through today.
- 4. The district has been recognized throughout its over one-hundred-fifty-year history as the civic, commercial and cultural center of the community.

The Bountiful History Commission is currently working toward designation of this historic district. This past spring the city council recognized the area as a historic district to be known as the *Bountiful Fort Historic District*. Signs have been recently placed to

designate the district boundaries. Intensive Level Surveys (ILS) are currently being performed on eleven twentieth-century buildings within the potential district to help develop context for the area. Two other buildings outside of the survey area were also selected for ILS work. The thirteen buildings are:

275 East 200 South, circa 1900-1937

73 West 100 North, circa 1903

94 North 100 East, circa 1917

197 East 500 South, circa 1917

190 South Main Street, circa 1919

195 North Main Street, circa 1930

390 South 100 East, circa 1931

49 West 300 North, circa 1939

355 North 400 East, circa 1947

115 East 200 South, circa 1955

55 East 300 South, circa 1959

676 East 500 South, circa 1914 (not in Plat A area)

390 North and 1000 East, circa 1910 (not in Plat A area)

#### **Further survey work**

This survey should be start of a series of surveys for the city. Previous surveys performed in the 1980s were selective and evaluated only historic buildings along the main arterial roads (e.g. Main Street, 200 West, 400 East, Orchard Drive, etc.). This data needs to be updated and expanded. There are three options for further survey work. The first, probably the most effective and expensive, would be to use the Plat A survey as a base for divided the city into quadrants. Because Bountiful has so many residences from the postwar era at the base of the foothills, it is recommended to start at the north or east quadrants and work clockwise through the city. The second option is to perform standard surveys along the arterials. Outside of the proposed historic district, the highest concentration of historic homes is found along the arterial roads mention above and it is possible the proposed historic district at the city's core could be expanded to include those neighborhoods. The third option would be to map out subdivision development (with plat boundaries and dates) to pinpoint potential districts of eligible post-war housing. For example, two good candidates would be the circa 1940s subdivision north of the Bountiful Junior High, or the 1950s development east of 400 East. Other areas, for example, west of Plat A where there has been a lot of recent commercial development or

the high east bench could be conducted as selective surveys. The twentieth-century transformation of Bountiful from a series of orchards and farms loosely linked by a commercial core to a suburban bedroom community can best be told by understanding the development that surrounds the Plat A historic center.

At the request of the Bountiful Historic Commission, the surveyor compiled a list of historic properties in the neighborhoods bordering the historic district. The adjacent neighborhoods would be the best place to start further RLS work and these individual properties are possible candidates for future ILS work. In the outlying neighborhoods, the "A" properties as identified in the SHPO database on the past surveys could also be considered for ILS work or for individual National Register nominations. The Bountiful dwellings book is also a resource for potential individual nominations. The following properties are within six blocks of the potential historic district, but were not included in the Bountiful dwellings book:

435 N. 200 West	606 S. 600 East
895 N. 200 West	
958 N. 200 West	6 N. 800 East
	196 N. 800 East
620 E. 400 North	
689 E. 400 North	521 E. 900 North
805 E. 400 North	
250 W. 400 North	295 E. 900 South
366 W. 400 North	
386 W. 400 North	90 W. 1050 South
402 W. 400 North	146 W. 1050 South
420 W. 400 North	154 W. 1050 South
444 W. 400 North	
	575 E. Center Street
480 N. 400 East	
523 N. 400 East	515 N. Main Street
923 N. 400 East	730 N. Main Street
995 N. 400 East	780 N. Main Street
1280 N. 400 East	785 N. Main Street
	840 N. Main Street
702 E. 500 South	605 S. Main Street
735 E. 500 South	
845 E. 500 South	234 E. Mill Street
870? E. 500 South	261 E. Mill Street
657 N. 500 West (West Bountiful?)	910 S. Orchard Drive
800? N. 500 West	1015 S. Orchard Drive
	1035? S. Orchard Drive

#### Selected Resources:

- Architectural Survey Data for Bountiful. Report generated by the Utah State Office of Historic Preservation, December 2003.
- Bountiful Cemetery Records.
- Bountiful Area Historic Sites: Tour Guide Booklet. Presented by the Bountiful Area Historic Sites Committee, [1992].
- Bountiful Utah Reconnaissance Survey Research Report, 1986. Prepared by Cooper/Roberts Architects. Available at the Utah State Historic Preservation Office.
- Carter, Thomas and Peter Goss. *Utah's Historic Architecture*, 1847-1940: A Guide. Salt Lake City, Utah: University of Utah Press, 1988.
- Daughters of Utah Pioneers, *East of Antelope Island*. Salt Lake City, Utah: Daughters of Utah Pioneers, Publishers Press, 1948.
- Davis County Clipper.
- Dwellings: A Guide to Early Bountiful Homes Built Before 1900. Published by the Bountiful Area Centennial Commission. Bountiful, Utah: Carr Printing Company Inc., 1993. Reprint 2004.
- Foy, Leslie T. *The City Bountiful: Utah's Second Settlement from Pioneers to Present.*Bountiful, Utah: Horizon Publications, 1975.
- Jenson, Andrew. Encyclopedic History of the Church of Jesus Christ of Latter-day Saints. Salt Lake City, Utah: Deseret News Printing Company.
- Leonard, Glen M. A History of Davis County. Salt Lake City, Utah: Utah State Historical Society and Davis County Commission, 1999.
- [Map of Plat A indicating the location of early pioneer homesteads.] Available from the Bountiful Historic Commission.
- Pioneers and Prominent Men of Utah. Sons of Utah Pioneers, 1935.
- Pioneer Women of Faith and Fortitude. Daughter of Utah Pioneers, 1998.

Plat Maps & Title Abstracts. Available at the Davis County Recorder's Office.

R. L. Polk Directories, Salt Lake City Suburban including Bountiful, 1951-1960. Available at the Utah State Historical Society Information Center.

Sanborn Fire Insurance Maps, Bountiful, 1917 and 1930. Available at the Utah State Historical Society Information Center.

Tax Cards. Available at the Davis County Assessor's Office.

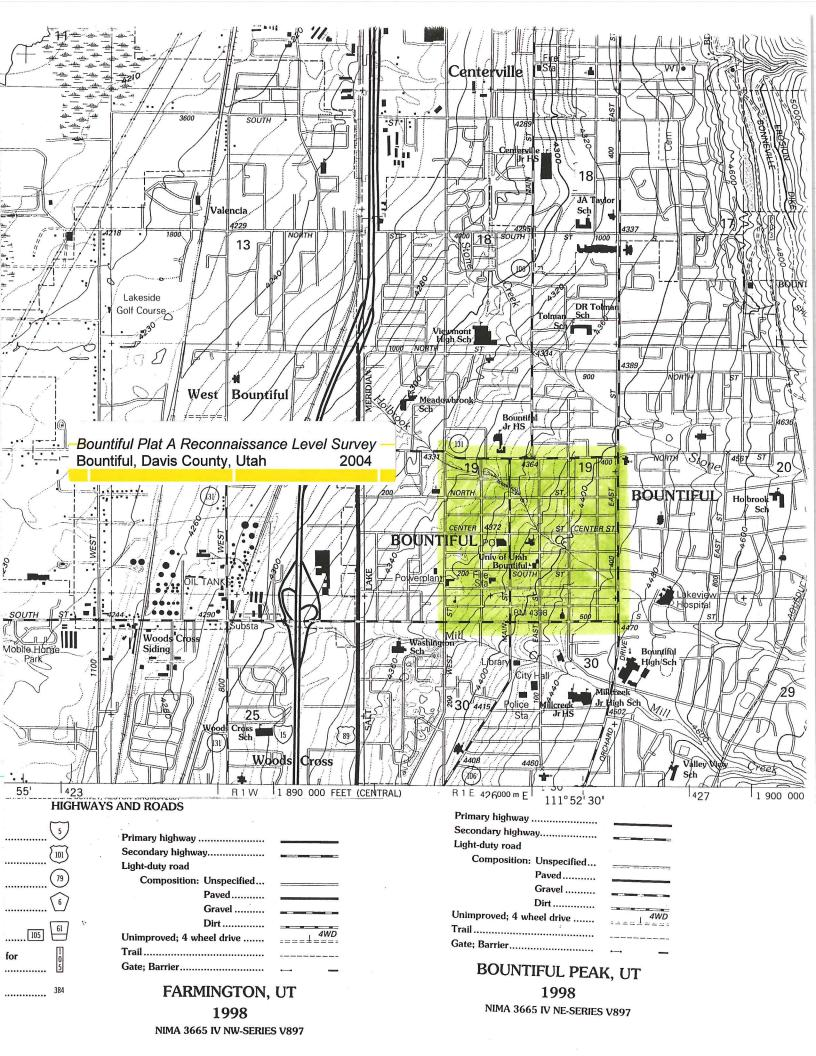
United States Census, Bountiful Precincts, 1850 —1930.

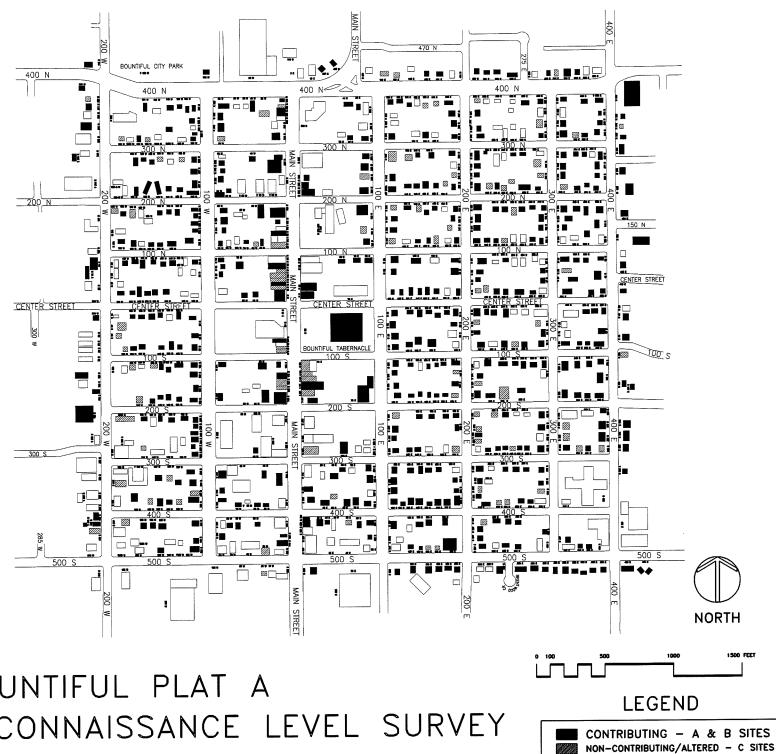
*Utah History Encyclopedia*, Allan Kent Powell, ed. Salt Lake City, Utah: University of Utah Press, 1994.

Utah State Gazetteers, 1874 — 1931.

Appendix A Maps

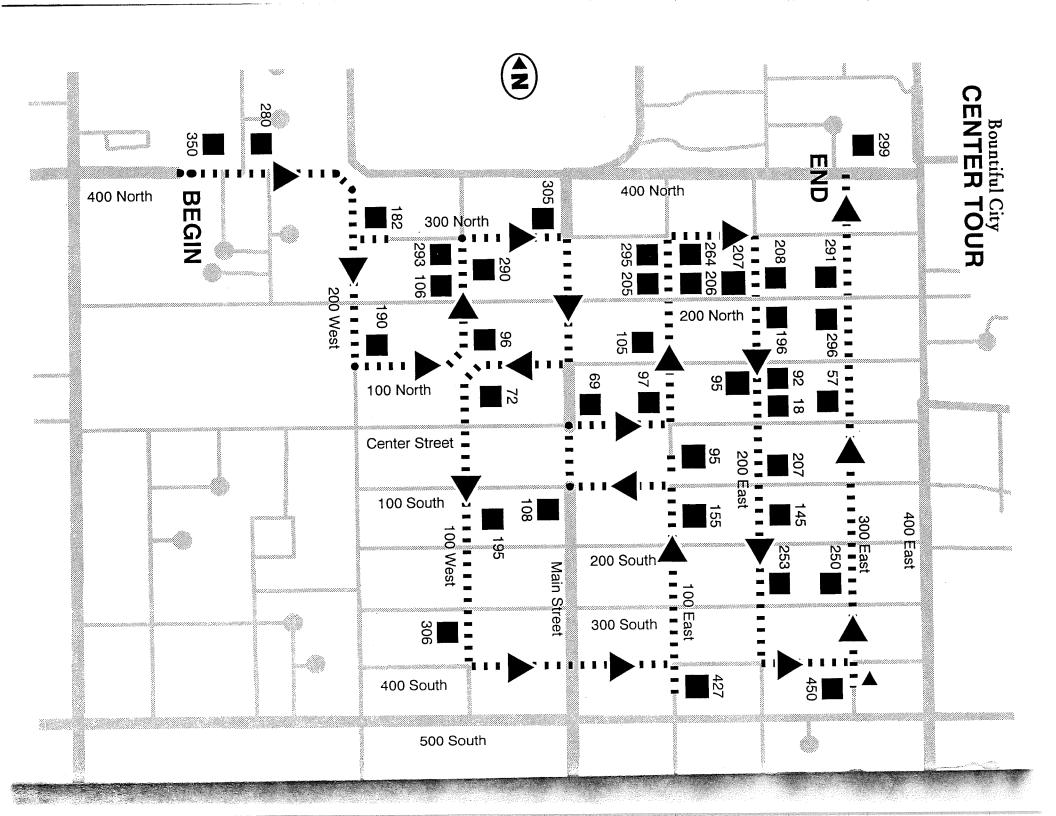
	230100964
	Red Armando (Alexandro)
	Westington
	A-A-A-A-A-A-A-A-A-A-A-A-A-A-A-A-A-A-A-
	SECONS CONFERENCE
	William Programme and American State of the Control





NON-CONTRIBUTING/OUT-OF-PERIOD - D SITES

BOUNTIFUL PLAT A RECONNAISSANCE LEVEL SURVEY BOUNTIFUL, DAVIS COUNTY, UTAH, 2004





BOUNTIFUL HISTORIC DISTRICT BOUNTIFUL, DAVIS COUNTY, UTAH, 2004

#### **LEGEND**

**BOUNDARY OF HISTORIC DISTRICT** CONTRIBUTING - A & B SITES

NON-CONTRIBUTING/ALTERED - C SITES

NON-CONTRIBUTING/OUT-OF-PERIOD - D SITES

Appendix B
Digital Contact Sheets
& Database Printouts



56 N 100 East B



96 N 100 East B



96 N 100 East (outbuilding)



105 N 100 East A



106 N 100 East C



131 N 100 East C



138 N 100 East B



138 N 100 East (garage)



164 N 100 East B



180 N 100 East C



195 N 100 East B



205 N 100 East A

					Ciun Sii	uie misionic i reservation c	jjice		
Address/	Eval./	OutB	Y	r.(s)	Materials	Styles	Plan (Type)/ Orig. Use	Survey Year RLS/ILS/Gen	
Property Name	Ht	N/C	В	ailt	Materials	<b>3.9,10</b>	ğ		
56 N 100 EAST	В	0/1	c.	1940	ROCK-FACED BRICK ALUM./VINYL SIDING	PERIOD REVIVAL: OTHER	PERIOD COTTAGE	04	
		1.5			ALOM:/ VINTL SIDING		SINGLE DWELLING		
96 N 100 EAST	В	1/0 1	c.	1950	ASBESTOS SIDING	EARLY RANCH (GEN.)	EARLY RANCH / RESIDENTIAL (GEN.)	04	GARAGE & WORKSHOP
105 N 100 EAST	A	0/1	c.	1869	REGULAR BRICK	CLASSICAL: OTHER	HALL-PARLOR	04 88	(86 RLS: COM) HOLBROOK/NAYLOR HSE
JOSEPH HOLBROOK HOUS	E	1			STONE:OTHER/UNDEF.		SINGLE DWELLING	93	
106 N 100 EAST	С	2/0	c.	1920	REGULAR BRICK	BUNGALOW	BUNGALOW	04	NEW SIDE ADDITION & SIDING
		1			ALUM./VINYL SIDING		SINGLE DWELLING		
131 N 100 EAST	C	2/0 1	c.	1950	ALUM./VINYL SIDING	POST-WWII: OTHER	EARLY RANCH / SINGLE DWELLING	04	SIDING, ADDITION & NEW BAY?
138 N 100 EAST	В	0/1	c.	1915	ROCK-FACED CONC. B	LKBUNGALOW	BUNGALOW	04	NEWER PORCH COLS & WINDOWS; GREAT GARAGE
		1					SINGLE DWELLING		WINDOWS, GIERTI GIZZIOZ
164 N 100 EAST	В	1/0	c.	1915	ALUM./VINYL SIDING	20TH CENTURY: OTHER	OTHER RESIDENTIAL	04	
		1			SHINGLE SIDING		SINGLE DWELLING		
180 N 100 EAST	С	0/0 1	c.	1915	ALUM./VINYL SIDING	BUNGALOW	BUNGALOW SINGLE DWELLING	04	NEWER SIDING
195 N 100 EAST	В	0/1	c.	1900	REGULAR BRICK	VICTORIAN ECLECTIC	CROSSWING	04	(86 RLS: COM)
NAYLOR/TROWBRIDGE H	OUSE	1.5				QUEEN ANNE	SINGLE DWELLING		
205 N 100 EAST	Α	0/1	c.	1875	REGULAR BRICK	GREEK REVIVAL	CROSSWING	04	(86 RLS: COM)
DAVID & REGINA STOKER	RHOUSE	1.5				VICTORIAN ECLECTIC	SINGLE DWELLING	93	

<sup>?=</sup>approximate addressEvaluation Codes: A=eligible/architecturally significant B=eligible C=ineligible/altered D=ineligible/out of period U=undetermined/lack of info X=demolished

# BOUNTIFUL PLAT A RECONNAISSANCE LEVEL SURVEY Bountiful, Davis, Utah – 2004



205 N 100 East (second view)



206 N 100 East A



206 N 100 East (outbuilding)



244 N 100 East B



245 N 100 East C



264 N 100 East C



265 N 100 East A



295 N 100 East B



305 N 100 East A



308 N 100 East A



308 N 100 East (garage)



321-327 N 100 East

Address/	Eval./	OutB	Yr.(s)	Materials	Styles	Plan (Type)/ Orig. Use	Survey Year RLS/ILS/Gen	Comments/ NR Status
Property Name	Ht	N/C	Built	Materials	Styles	Orig. Use	TELS/TES/GG	
206 N 100 EAST GREEN, EMILY, HOUSE		0/1 1.5	c. 188	7 REGULAR BRICK BRICK:OTHER/UNDEF.	VICTORIAN ECLECTIC	FOURSQUARE (BOX) SINGLE DWELLING		BRICK BOX NR
244 N 100 EAST	В	0/0 1	c. 19	32 STRIATED BRICK	EARLY RANCH (GEN.)	EARLY RANCH WITH SINGLE DWELLING	04	
245 N 100 EAST	C	1/1	c. 19	80 REGULAR BRICK ALUM./VINYL SIDING	BUNGALOW	BUNGALOW SINGLE DWELLING		NEW FRONT PORCH ADDITION (86 RLS: PER GAR)
264 N 100 EAST	C	1/1	c. 18	70 REGULAR BRICK STUCCO/PLASTER	VICTORIAN ECLECTIC POST-WWII: OTHER	HALL-PARLOR	04	(86 RLS: ADD NE,HIDE OR); POP- TOP & NEWER WINDOWS
TOLMAN, JUDSON & S.  265 N 100 EAST		0/1	c. 19	45 REGULAR BRICK	MINIMAL TRADITIONAL	SINGLE DWELLING  WWII-ERA COTTAGE SINGLE DWELLING	93	
295 N 100 EAST	В	0/1	18	90 REGULAR BRICK	VICTORIAN ECLECTIC QUEEN ANNE	CENTRAL BLK W/ PROJ	04	
STOKER, DAVID,JR., &	EMMA,	1			-	SINGLE DWELLING	93	
305 N 100 EAST SMEDLEY/HEPWORTH		0/1 1	c. 19	25 SHINGLE SIDING REGULAR BRICK	BUNGALOW PICTURESQUE: OTHER	BUNGALOW SINGLE DWELLING	04	HYBRID
308 N 100 EAST	· A	0/1 1	c. 19	35 REGULAR BRICK	ENGLISH COTTAGE	PERIOD COTTAGE SINGLE DWELLING	04	FRAME GARAGE
321 N 100 EAST	D D	1/0 1	c. 19	65 ROMAN BRICK	MODERN: OTHER	OTHER APT./HOTEL MULTIPLE DWELLING	04	ADDRESS: 321-327 N



330 N 100 East D



360 N 100 East D



375-389 N 100 East D



15 S 100 East B



25 S 100 East B



57 S 100 East B



95 S 100 East A



103 S 100 East B



145 S 100 East B



155 S 100 East A



205 S 100 East C



247 S 100 East B

Address/	F	val./	OutB	Y	r.(s)	Ciun Siui	e Historie Preservation o	Plan (Type)/	Survey Year	Comments/
Property Nam					` ,	Materials S	Styles	Orig. Use	RLS/ILS/Gen	NR Status
		Ht	N/C	В	uilt					
330 N	100 EAST	D	1/0 2	c.	1980	REGULAR BRICK	LATE 20TH CENT:OTHER	BOXCAR APT. MULTIPLE DWELLING	04	5 UNITS
360 N	100 EAST	D	0/0	c.	1985	REGULAR BRICK ALUM./VINYL SIDING	LATE 20TH CENT:OTHER	OTHER LATE 20TH C.	04	
			1					SINGLE DWELLING		
375 N	100 EAST	D	0/0 1	c.	1965	REGULAR BRICK	RANCH/RAMBLER (GEN.)	OTHER APT./HOTEL MULTIPLE DWELLING	04	ADDRESS: 375-389 N, 4 UNITS
15 S	100 EAST	В	0/0 1	c.	1955	REGULAR BRICK	EARLY RANCH (GEN.)	EARLY RANCH WITH SINGLE DWELLING	04	
25 S	100 EAST	В	0/0 1	c.	1950	STRIATED BRICK	MINIMAL TRADITIONAL	WWII-ERA COTTAGE SINGLE DWELLING	04	
57 S	100 EAST	В	0/1	Ċ.	1945	CLAPBOARD SIDING	MINIMAL TRADITIONAL	PERIOD COTTAGE	04	PER GAR
<i>37 5</i>	A00 DA10 I	-	1			STONE:OTHER/UNDEF.	ENGLISH TUDOR	SINGLE DWELLING		
95 S	100 EAST	A	0/1		1880	REGULAR BRICK DROP/NOVELTY SIDING	GREEK REVIVAL	CENTRAL PASSAGE	04	BRICK GR (OLD)
HOLBROOK,	WILLIAM & POLLY	,	1.5			DROP/NOVELTY SIDING	CLASSICAL. OTHER	SINGLE DWELLING	93	
103 S	100 EAST	В	0/2 1	c.	1920	ASBESTOS SIDING	BUNGALOW	BUNGALOW SINGLE DWELLING	04	
145 S	100 EAST	В	0/1	c.	1940	STRIATED BRICK	BUNGALOW	PERIOD COTTAGE	04	
			1				COLONIAL REVIVAL	SINGLE DWELLING		
	100 EAST IUR & SARAH, HOU	A SE	1/0 1.5		1882 1908	STUCCO/PLASTER	VICTORIAN ECLECTIC	CROSSWING SINGLE DWELLING	04 91 93	
205 S	100 EAST	С	0/1 1	c.	1920	ALUM./VINYL SIDING	20TH CENTURY: OTHER	OTHER RESIDENTIAL SINGLE DWELLING	04	NEWER SIDING & WINDOWS
247 S	100 EAST	В	1/0 1	c.	1955	REGULAR BRICK	RANCH/RAMBLER (GEN.)	RANCH / RAMBLER SINGLE DWELLING	04	

?=approximate addressEvaluation Codes: A=eligible/architecturally significant B=eligible C=ineligible/altered D=ineligible/out of period U=undetermined/lack of info X=demolished



267 S 100 East B



276-298 S 100 East D



295 S 100 East A



304 S 100 East B



330 S 100 East A



357 S 100 East B



360-362 S 100 East D



375 S 100 East B



390 S 100 East A



406 S 100 East B



427 S 100 East A



427 S 100 East (garage)

						Utan Sta	ue Historic Preservation C	<del>-</del>	G	Commental
Address/	_	Eval./	OutB	Yı	r.(s)	Materials	Styles	Plan (Type)/ Orig. Use	Survey Year RLS/ILS/Gen	
Property Nam	e	Ht	N/C	Βι	ıilt	Matchiais	Styles	origi coo		
267 S	100 EAST	В	0/0 1	c.	1950	REGULAR BRICK	EARLY RANCH (GEN.)	EARLY RANCH / SINGLE DWELLING	04	
276 S	100 EAST	D	4/0 1	c.	1980	ALUM./VINYL SIDING	LATE 20TH CENT:OTHER	OTHER APT./HOTEL MULTIPLE DWELLING	04	ADDRESS: 276-298 S, 12 UNITS
295 S	100 EAST	A	0/1	c.	1905	REGULAR BRICK	BUNGALOW VICTORIAN: OTHER	BUNGALOW	04	O-P GAR; TRANSITION
			1			ASBESTOS SIDING	VICTORIAN. OTHER	SINGLE DWELLING	96	
304 S	100 EAST	В	0/1	c.	1860	STUCCO/PLASTER	GREEK REVIVAL PERIOD REVIVAL: OTHER	OTHER RESIDENTIAL	04	COM; FRONT ADDITION HISTORIC?
			1.5				FERIOD REVIVAL. OTHER	SINGLE DWELLING		
330 S	100 EAST	A	0/1 1	c.	1945	OVERSIZED BRICK	POST-WWII: OTHER	OTHER APT./HOTEL MULTIPLE DWELLING	04	4 UNITS
357 S	100 EAST	В	0/1 1	c.	1950	ASBESTOS SIDING	EARLY RANCH (GEN.)	EARLY RANCH / SINGLE DWELLING	04	
360 S	100 EAST	D	0/0	c.	1990	ALUM./VINYL SIDING	LATE 20TH CENT:OTHER MANSARD	DOUBLE HOUSE /	04	ADDRESS: 360-362 S
			1.5				IVIAIVSAND	MULTIPLE DWELLING		
375 S	100 EAST	В	0/0 1	c.	1955	REGULAR BRICK	RANCH/RAMBLER (GEN.)	RANCH WITH GARAGE SINGLE DWELLING	04	
390 S	100 EAST	A	0/1	c.	1930	REGULAR BRICK	ENGLISH COTTAGE ENGLISH TUDOR	PERIOD COTTAGE	04	
			1.5				ENGLISH TODOK	SINGLE DWELLING		
406 S	100 EAST	В	0/1	c.	1920	REGULAR BRICK	BUNGALOW PRAIRIE SCHOOL	BUNGALOW	04	NEWER BAY ON SIDE
			1				FRAIRIE SCHOOL	SINGLE DWELLING		
427 S	100 EAST	A	1/1	c.	1890	SHINGLE SIDING REGULAR BRICK	VICTORIAN ECLECTIC	CENTRAL BLK W/ PROJ	04	GARAGE CONVERSION
DAVIS HOUS	SE		1.5			REGULAR BRICK		SINGLE DWELLING		

<sup>?=</sup>approximate addressEvaluation Codes: A=eligible/architecturally significant B=eligible C=ineligible/altered D=ineligible/out of period U=undetermined/lack of info X=demolished

# BOUNTIFUL PLAT A RECONNAISSANCE LEVEL SURVEY Bountiful, Davis, Utah – 2004



460 S 100 East B



? 475 S 100 East D



485 S 100 East D



505 S 100 East A

100 NORTH



50 E 100 North B



70 E 100 North B



96 E 100 North B



125 E 100 North D



130 E 100 North B



131 E 100 North B



157 E 100 North B

Utan State Historic Freservation Office										
Address/ Property Nam		val./	OutB	Yı	r.(s)	Materials	Styles	Plan (Type)/ Orig. Use	Survey Year RLS/ILS/Gen	
11 operty 1 am		Ht	N/C	Bu	uilt		•	_		
460 S	100 EAST	В	1/1 1	c.	1935	REGULAR BRICK	ENGLISH TUDOR	PERIOD COTTAGE SINGLE DWELLING	04	NOW MAPLE HILLS REALTY
? 475 S	100 EAST	D	0/0	c.	1980	ALUM./VINYL SIDING	NEO-VICTORIAN	OTHER LATE 20TH C.		LOOKS LIKE CARRIAGE HOUSE FOR 485 S
			1.5					RESIDENTIAL (GEN.)		
485 S	100 EAST	D	0/0	c.	1980	ALUM./VINYL SIDING REGULAR BRICK	NEO-VICTORIAN	OTHER LATE 20TH C.	04	
			1.5					SINGLE DWELLING		
	100 EAST EY AND PRISCILLA,	A	0/0 1		1888	REGULAR BRICK	VICTORIAN ECLECTIC	CROSSWING SINGLE DWELLING	04 93	
50 E	100 NORTH	В	0/0	c.	1940	ALUM./VINYL SIDING	POST-WWII: OTHER	OTHER RESIDENTIAL SINGLE DWELLING	04	
70 E	100 NORTH	В	0/0 1	c.	1940	ALUM./VINYL SIDING	MINIMAL TRADITIONAL	WWII-ERA COTTAGE SINGLE DWELLING	04	
96 E	100 NORTH	В	0/1	c.	1940	ALUM./VINYL SIDING	MINIMAL TRADITIONAL	WWII-ERA COTTAGE	04	PER GAR-WOOD
			1					SINGLE DWELLING		
125 E	100 NORTH	D	0/0	c.	1960	OVERSIZED BRICK ALUM./VINYL SIDING	SPLIT LEVEL (GEN.)	SPLIT LEVEL	04	
130 E	100 NORTH	В	0/1 1	c.	1955	REGULAR BRICK	RANCH/RAMBLER (GEN.)	RANCH / RAMBLER SINGLE DWELLING	04	
131 E	100 NORTH	В	0/1 1	c.	1950	REGULAR BRICK	RANCH/RAMBLER (GEN.)	RANCH / RAMBLER SINGLE DWELLING	04	
157 E	100 NORTH	В	1/0 1	c.	1940	ALUM./VINYL SIDING	20TH CENTURY: OTHER	OTHER RESIDENTIAL SINGLE DWELLING	04	



160 E 100 North (#1) D



160 E 100 North (#2) D



165 E 100 North C



181-183 E 100 North D



195 E 100 North A



207 E 100 North B



207 E 100 North (garage)



223 E 100 North B



233 E 100 North B



236 E 100 North B



243 E 100 North C



246 E 100 North

Address/	Eval./	OutB	Yr.(s)	Materials	Styles	Plan (Type)/ Orig. Use	Survey Yea RLS/ILS/Ger	r Comments/ n NR Status
Property Name	Ht	N/C	Built	Matthas	Styles	0.1g. 0.00		
? 160 E 100 NORTH	D	0/0 1.5	c. 1980	STRIATED BRICK	MODERN: OTHER	OTHER APT./HOTEL MULTIPLE DWELLING	04	4 UNITS
160 E 100 NORTH	D	1/0 1.5	c. 1980	STRIATED BRICK	MODERN: OTHER	OTHER APT./HOTEL MULTIPLE DWELLING	04	4 UNITS
165 E 100 NORTH	C	0/1	c. 1910	REGULAR BRICK STONE:OTHER/UNDEF.	POST-WWII: OTHER BUNGALOW	OTHER RESIDENTIAL	04	NEW ATTHD GAR
		1		IMITATION STONE		SINGLE DWELLING		
181 E 100 NORTH	D	1/0 1	c. 1975	REGULAR BRICK	MODERN: OTHER	DOUBLE HOUSE / MULTIPLE DWELLING	04	ADDRESS: 181-183 S
195 E 100 NORTH	A	0/1 1	c. 1935	REGULAR BRICK	ENGLISH COTTAGE	PERIOD COTTAGE SINGLE DWELLING	04	
207 E 100 NORTH	В	0/1	c. 1925	REGULAR BRICK	PERIOD REVIVAL: OTHER COLONIAL REVIVAL	PERIOD COTTAGE	04	
		1			CODOTAND REVIVE	SINGLE DWELLING		
223 E 100 NORTH	В	0/1 1	c. 1950	REGULAR BRICK	EARLY RANCH (GEN.)	EARLY RANCH / SINGLE DWELLING	04	
233 E 100 NORTH	В	0/1 1	c. 1950	ALUM./VINYL SIDING	EARLY RANCH (GEN.)	EARLY RANCH / SINGLE DWELLING	04	
236 E 100 NORTH	В	0/1 1	c. 1950	STRIATED BRICK	EARLY RANCH (GEN.)	EARLY RANCH / SINGLE DWELLING	04	
243 E 100 NORTH	C	0/1	c. 1945	ASBESTOS SIDING ALUM./VINYL SIDING	BUNGALOW	BUNGALOW	04	NEW SIDING & BAY
		1		ALUMI / VIIN I L SIDING		SINGLE DWELLING		
246 E 100 NORTH	A	0/1 1	c. 1946	STRIATED BRICK	EARLY RANCH (GEN.)	EARLY RANCH / SINGLE DWELLING	04	

## BOUNTIFUL PLAT A RECONNAISSANCE LEVEL SURVEY Bountiful, Davis, Utah – 2004



253-257 E 100 North D



254-260 E 100 North D



259-261 E 100 North D



263 E 100 North



264-270 E 100 North D



276 E 100 North D



324 E 100 North B



339 E 100 North D



345 E 100 North B



364 E 100 North A



42 W 100 North A



52 W 100 North C

					Ulan Si	uie misioric rreservation (	njjice		
Address/ Property Nam	e	Eval./	OutB	Yr.(s)	Materials	Styles	Plan (Type)/ Orig. Use	Survey Year RLS/ILS/Gen	
rroperty rum	•	Ht	N/C	Built		•	-		
253 E	100 NORTH	D	1/0	c. 200	0 REGULAR BRICK ALUM./VINYL SIDING	LATE 20TH CENT:OTHER	ROW HOUSE	04	ADDRESS: 253-257 S, 3 UNITS
			2		ALOM./VINTL SIDING		MULTIPLE DWELLING		
254 E	100 NORTH	D	1/0 2	c. 196	0 REGULAR BRICK	POST-WWII: OTHER	BOXCAR APT. MULTIPLE DWELLING	04	ADDRESS: 254-260 E
259 E	100 NORTH	D	0/0	c. 200	0 REGULAR BRICK ALUM,/VINYL SIDING	LATE 20TH CENT:OTHER	ROW HOUSE	04	ADDRESS: 259-261 S, 3 UNITS
			2		ALOM, VIVIE SIDING		MULTIPLE DWELLING		
263 E	100 NORTH	A	0/1 1	c. 194	0 CLAPBOARD SIDING	MINIMAL TRADITIONAL	WWII-ERA COTTAGE SINGLE DWELLING	04	
264 E	100 NORTH	D	0/0 2	c. 196	0 REGULAR BRICK	POST-WWII: OTHER	BOXCAR APT. MULTIPLE DWELLING	04	ADDRESS: 264-270 E
276 E	100 NORTH	D	0/0	c. 200	0 REGULAR BRICK ALUM./VINYL SIDING	LATE 20TH CENT:OTHER	DOUBLE HOUSE /	04	ADDRESS 276-278
			2		ALUM./ VIN 1L SIDING		MULTIPLE DWELLING		
324 E	100 NORTH	В	1/1 1	c. 194	5 CLAPBOARD SIDING	MINIMAL TRADITIONAL	WWII-ERA COTTAGE SINGLE DWELLING	04	
339 E	100 NORTH	D	1/0 1	c. 200	00 REGULAR BRICK	LATE 20TH CENT:OTHER	OTHER LATE 20TH C. SINGLE DWELLING	04	
345 E	100 NORTH	В	0/0 1	c. 19:	9 STRIATED BRICK	RANCH/RAMBLER (GEN.)	RANCH WITH GARAGE SINGLE DWELLING	04	
364 E	100 NORTH	A	0/1 1	c. 194	5 ASBESTOS SIDING	MINIMAL TRADITIONAL	WWII-ERA COTTAGE SINGLE DWELLING	04	
42 W	100 NORTH	Α	1/0	c. 19	25 REGULAR BRICK STUCCO/PLASTER	BUNGALOW	BUNGALOW	04	
			1		510CCO/FLASTER		SINGLE DWELLING		
52 W	100 NORTH	C	0/0 1	c. 19	5 ROCK-FACED CONC. F	BLKBUNGALOW	BUNGALOW SINGLE DWELLING	04	PORCH ENCLOSURE & ADDITION

<sup>?=</sup>approximate addressEvaluation Codes: A=eligible/architecturally significant B=eligible C=ineligible/altered D=ineligible/out of period U=undetermined/lack of info X=demolished

# BOUNTIFUL PLAT A RECONNAISSANCE LEVEL SURVEY Bountiful, Davis, Utah – 2004



73 W 100 North A



74 W 100 North A



80 W 100 North (rear) D



90 W 100 North D



96 W 100 North A



121-125 W 100 North D



127-133 W 100 North



138-140 W 100 North B



143 W 100 North B



153 W 100 North A



154 W 100 North B



159 W 100 North B

Address/ Property Name	Eval./	OutB	Yr	Mat	terials	Styles	Plan (Type)/ Orig. Use	Survey Year RLS/ILS/Ger	r Comments/ n NR Status
	Ht	N/C	Bu	lt					
73 W 100 NORTH	Α	0/1	c.	.895 SHING	LE SIDING LAR BRICK	QUEEN ANNE VICTORIAN ECLECTIC	CROSSWING	04	PER GAR
		1		KEGOL	AR BRICK	VICTORIAN LELLETTE	SINGLE DWELLING		
74 W 100 NORTH	A	1/0	c.	.920 REGUL	AR BRICK	BUNGALOW PRAIRIE SCHOOL	BUNGALOW	04	NEW GAR
		1					SINGLE DWELLING		
? 80 W 100 NORTH	D	0/0 1	c.	1970 CONCE	RETE BLOCK	OTHER/UNCLEAR STYLE	COMM./INDUSTRIAL WAREHOUSE	04	
90 W 100 NORTH	D	0/1 1	c.	1960 ROMA	N BRICK	MODERN: OTHER	1-PART BLOCK BUSINESS/OFFICE	04	KIRKLAND SIGNS
96 W 100 NORTH	A	0/1	c.	1860 REGUI	AR BRICK	GREEK REVIVAL VICTORIAN: OTHER	TEMPLE FORM	04	SIDE ADDITION
		1.5				VICTORIAN. OTTER	SINGLE DWELLING	93	
121 W 100 NORTH	D	0/0 1.5	c.	2000 ALUM	/VINYL SIDING	LATE 20TH CENT:OTHER	DOUBLE HOUSE / MULTIPLE DWELLING	04	
127 W 100 NORTH	D	0/0 1.5	c.	2000 ALUM.	/VINYL SIDING	LATE 20TH CENT:OTHER	DOUBLE HOUSE / MULTIPLE DWELLING	04	ADDRESS: 127-133
138 W 100 NORTH	В	0/1 1	c.	1955 REGUI	LAR BRICK	RANCH/RAMBLER (GEN.)	DOUBLE HOUSE / MULTIPLE DWELLING	04	DUPLEX; ADDRESS: 138-140 W
143 W 100 NORTH	В	0/0 1	c.	1940 ALUM	/VINYL SIDING	PERIOD REVIVAL: OTHER	WWII-ERA COTTAGE SINGLE DWELLING	04	
153 W 100 NORTH	A	0/1 1	c.	1940 REGUI	LAR BRICK	ENGLISH COTTAGE	PERIOD COTTAGE SINGLE DWELLING	04	PER.GAR.
154 W 100 NORTH	В	0/1	c.		BOARD SIDING LAR BRICK	PERIOD REVIVAL: OTHER	PERIOD COTTAGE	04	PER GAR
		1.5		KEGUI	LAN DRICK		SINGLE DWELLING		
159 W 100 NORTH	В	0/1	c.	1915 REGUI	LAR BRICK	BUNGALOW	BUNGALOW	04	PER.GAR
		1					SINGLE DWELLING		

# BOUNTIFUL PLAT A RECONNAISSANCE LEVEL SURVEY Bountiful, Davis, Utah – 2004



164 W 100 North A



174 W 100 North D



175 W 100 North B



180 W 100 North B



181 W 100 North B

100 SOUTH



185 W 100 North A



190 W 100 North B



190 W 100 North (110 N 200 West)



16 E 100 South D



134 E 100 South A



135 E 100 South B

(printout date:2004)

A 33/	True! /	O4D	Vm (a)		ine months of reservation of	Plan (Type)/	Survey Vear	· Comments/
Address/ Property Name	Evai./	OutB	11.(8)	Materials	Styles	Orig. Use	RLS/ILS/Gen	
	Ht	N/C	Built					
164 W 100 NORTH	A	0/1	c. 1940	CLAPBOARD SIDING	PERIOD REVIVAL: OTHER	PERIOD COTTAGE	04	PER GAR
		1.5		REGULAR BRICK		SINGLE DWELLING		
174 W 100 NORTH	D	0/1	c. 1940	STONE:OTHER/UNDEF.	POST-WWII: OTHER	EARLY RANCH /	04	
		1		ALUM./VINYL SIDING		SINGLE DWELLING		
175 W 100 NORTH	В	0/1	c. 1925	ALUM./VINYL SIDING	BUNGALOW	BUNGALOW	04	PER.GAR.
		1				SINGLE DWELLING		
180 W 100 NORTH	В	1/0 1	c. 1946	REGULAR BRICK	MINIMAL TRADITIONAL	WWII-ERA COTTAGE SINGLE DWELLING	04	
		1				DITTOLD DATE OF THE PARTY OF TH		
181 W 100 NORTH	В	1/0 1	c. 1959	REGULAR BRICK	RANCH/RAMBLER (GEN.)	RANCH / RAMBLER SINGLE DWELLING	04	
						DEDVOD GOTTLAGE	0.4	PER GAR
185 W 100 NORTH	Α	0/1	c. 1925	REGULAR BRICK	BUNGALOW COLONIAL REVIVAL	PERIOD COTTAGE	04	PER GAR
		1				SINGLE DWELLING		
190 W 100 NORTH	В	1/0	c. 1890	REGULAR BRICK	VICTORIAN ECLECTIC	CROSSWING	04	WIVES OF PERRIGRINE SESSIONS; ATTACHED TO 110 N 200 WEST
LUCINA AND EMMORETT		2			ITALIANATE	SINGLE DWELLING	93	
LUCINA AND EMMORETT		2						
16 E 100 SOUTH	D	0/0	c. 1970		LATE 20TH CENT:OTHER	1-PART BLOCK	04	ATTACHED TO 105 S MAIN
		1		STUCCO/PLASTER		BUSINESS/OFFICE		
134 E 100 SOUTH	A	1/0	c. 1925	STRIATED BRICK	PERIOD REVIVAL: OTHER	PERIOD COTTAGE	04	
13. 2 100 500 111	**		,, <b>-</b>		COLONIAL REVIVAL			
		1				SINGLE DWELLING		
135 E 100 SOUTH	В	1/0 1	c. 1955	STRIATED BRICK	EARLY RANCH (GEN.)	EARLY RANCH / SINGLE DWELLING	04	

<sup>?=</sup>approximate addressEvaluation Codes: A=eligible/architecturally significant B=eligible C=ineligible/altered D=ineligible/out of period U=undetermined/lack of info X=demolished

# BOUNTIFUL PLAT A RECONNAISSANCE LEVEL SURVEY Bountiful, Davis, Utah – 2004



145 E 100 South A



146 E 100 South D



156 E 100 South A



161 E 100 South A



166 E 100 South B



174 E 100 South A



194 E 100 South B



197 E 100 South D



207 E 100 South A



230 E 100 South B



231 E 100 South



240 E 100 South B

			_			ate Historic Preservation	ni on V	Samuel Van Commental
Address/		Eval./	OutB	Yr.(s	Materials	Styles	Plan (Type)/ Orig. Use	Survey Year Comments/ RLS/ILS/Gen NR Status
Property Nam	c	Ht	N/C	Built	Mattials	Styles	01.g. 030	
145 E	100 SOUTH	A	0/1	c. 19	10 REGULAR BRICK	ENGLISH COTTAGE ENGLISH TUDOR	PERIOD COTTAGE SINGLE DWELLING	04
			1				SHOLE DWELLING	
146 E	100 SOUTH	D	1/0 2	c. 19	90 REGULAR BRICK	LATE 20TH CENT:OTHER	BOXCAR APT. MULTIPLE DWELLING	04
156 E	100 SOUTH	A	0/1 1	c. 19	45 REGULAR BRICK	MINIMAL TRADITIONAL	PERIOD COTTAGE SINGLE DWELLING	04
161 E	100 SOUTH	A	0/1	c. 19	40 SHINGLE SIDING	ENGLISH COTTAGE COLONIAL REVIVAL	PERIOD COTTAGE	04
			1.5				SINGLE DWELLING	
167 E	100 SOUTH	В	0/0 1	c. 19	45 ALUM./VINYL SIDING	MINIMAL TRADITIONAL	WWII-ERA COTTAGE SINGLE DWELLING	04
174 E	100 SOUTH	A	0/1 1	c. 19	46 STRIATED BRICK	MINIMAL TRADITIONAL	WWII-ERA COTTAGE SINGLE DWELLING	04
194 E	100 SOUTH	В	1/0 1	c. 19	46 STRIATED BRICK	MINIMAL TRADITIONAL	EARLY RANCH / SINGLE DWELLING	04
197 E	100 SOUTH	D	0/0	c. 19	95 ALUM./VINYL SIDING REGULAR BRICK	LATE 20TH CENT:OTHER	OTHER LATE 20TH C.	04
			2		REGULAR BRICK		SINGLE DWELLING	
207 E	100 SOUTH	Α	0/1	18	96 STUCCO/PLASTER	VICTORIAN ECLECTIC GREEK REVIVAL	CROSSWING	04
HILL, WILLIA	AM AND		1.5			ORLER REVIVAL	SINGLE DWELLING	93
230 E	100 SOUTH	В	0/1 1	c. 19	50 ALUM./VINYL SIDING	MINIMAL TRADITIONAL	WWII-ERA COTTAGE SINGLE DWELLING	04
231 E	100 SOUTH	D	0/0 1	c. 19	65 OVERSIZED BRICK	RANCH/RAMBLER (GEN.)	RANCH / RAMBLER SINGLE DWELLING	04
240 E	100 SOUTH	В	0/1 1	c. 19	50 STRIATED BRICK	EARLY RANCH (GEN.)	EARLY RANCH WITH SINGLE DWELLING	04



243 E 100 South A



260 E 100 South B



261 E 100 South C



270 E 100 South B



275 E 100 South B



276 E 100 South B



280 E 100 South A



346 E 100 South A



347 E 100 South B



360 E 100 South B



363 E 100 South



395 E 100 South B

Address/	Ev	val./	OutB	Yr.(s)		ile Historie i reservation e	Plan (Type)/	Survey Year	
Property Name		Ht	N/C	Built	Materials	Styles	Orig. Use	RLS/ILS/Gen	NR Status
243 E 100	SOUTH	A	0/1	c. 1925	REGULAR BRICK	COLONIAL REVIVAL BUNGALOW	BUNGALOW	04	
			1				SINGLE DWELLING		
260 E 100	SOUTH	В	0/1 1	c. 1950	STRIATED BRICK	MINIMAL TRADITIONAL	WWII-ERA COTTAGE SINGLE DWELLING	04	
261 E 100	SOUTH	C	0/1	c. 1925	ALUM./VINYL SIDING	BUNGALOW	BUNGALOW		ADDRESS: 259-261 E; NEW SIDE
			1	c. 1990			SINGLE DWELLING		ADDITION & ATTACHED GARAGE
270 E 100	SOUTH	В	1/0	c. 1915	SHINGLE SIDING REGULAR BRICK	BUNGALOW	BUNGALOW	04	NEWER BAY WINDOW &
			1		REGOLAR BRICK		SINGLE DWELLING		
275 E 100	SOUTH	В	0/1 1	c. 1915	ASBESTOS SIDING	BUNGALOW	BUNGALOW SINGLE DWELLING	04	
276 E 100	SOUTH	В	0/0	c. 1955	ALUM./VINYL SIDING	RANCH/RAMBLER (GEN.)	RANCH WITH GARAGE	04	
280 E 100	) SOUTH	A	1 0/0 1	c. 1920	STRIATED BRICK	BUNGALOW	SINGLE DWELLING BUNGALOW SINGLE DWELLING	04	
346 E 100	) SOUTH	A	0/1	c. 1940	REGULAR BRICK		PERIOD COTTAGE	04	
			1			ENGLISH COTTAGE	SINGLE DWELLING		
347 E 100	) SOUTH	В	0/1	c. 1940	ALUM./VINYL SIDING	ENGLISH COTTAGE	PERIOD COTTAGE	04	
			1				SINGLE DWELLING		
360 E 100	) SOUTH	В	0/0 1	c. 1950	REGULAR BRICK	EARLY RANCH (GEN.)	EARLY RANCH WITH SINGLE DWELLING	04	
363 E 100	) SOUTH	A	0/1 1	c. 1945	SHINGLE SIDING	MINIMAL TRADITIONAL	WWII-ERA COTTAGE SINGLE DWELLING	04	
395 E 100	) SOUTH	В	0/0 1	c. 1950	ASBESTOS SIDING	MINIMAL TRADITIONAL	WWII-ERA COTTAGE SINGLE DWELLING	04	

<sup>?=</sup>approximate addressEvaluation Codes: A=eligible/architecturally significant B=eligible C=ineligible/altered D=ineligible/out of period U=undetermined/lack of info X=demolished



35 W 100 South A



125 W 100 South B



126 W 100 South B



138 W 100 South B



139 W 100 South B



145 W 100 South B



146 W 100 South B



149 W 100 South C



164 W 100 South B



170 W 100 South B



179 W 100 South C



186 W 100 South C

Address/	Eval./	OutR	Yr.(s)	Ciun Si	ute Mistorie i reservation e	Plan (Type)/	Survey Year	Comments/
Property Name				Materials	Styles	Orig. Use	RLS/ILS/Gen	
	Ht	N/C	Built					
35 W 100 SOUTH	A	0/2	c. 1920	REGULAR BRICK	BUNGALOW PRAIRIE SCHOOL	BUNGALOW	04	PERIOD GARAGES
		1			THE MICHIGAN	SINGLE DWELLING		
125 W 100 SOUTH	В	0/0 1	c. 1955	STRIATED BRICK	RANCH/RAMBLER (GEN.)	RANCH WITH GARAGE SINGLE DWELLING	04	
126 W 100 SOUTH	В	0/0	c. 1900	ASBESTOS SIDING	VICTORIAN: OTHER	CROSSWING	04	
		1				SINGLE DWELLING		
138 W 100 SOUTH	В	0/0 1	c. 1925	ASBESTOS SIDING	BUNGALOW	BUNGALOW SINGLE DWELLING	04	HISTORIC PORCH ENCLOSURE
139 W 100 SOUTH	В	0/1	c. 1940	ALUM./VINYL SIDING	MINIMAL TRADITIONAL	WWII-ERA COTTAGE	04	
		1				SINGLE DWELLING		
145 W 100 SOUTH	В	1/0	c. 192:	5 ALUM./VINYL SIDING	POST-WWII: OTHER	OTHER RESIDENTIAL	04	
		1				SINGLE DWELLING		
146 W 100 SOUTH	В	0/1	c. 192:	5 CLAPBOARD SIDING	BUNGALOW	BUNGALOW	04	
149 W 100 SOUTH	С	0/1	c. 194	ALUM./VINYL SIDING	POST-WWII: OTHER	OTHER RESIDENTIAL	04	MOVED? BRK FDN
		1				SINGLE DWELLING		
164 W 100 SOUTH	В	1/0 1	c. 194	5 ALUM./VINYL SIDING	MINIMAL TRADITIONAL	WWII-ERA COTTAGE SINGLE DWELLING	04	
170 W 100 SOUTH	В	0/1 1	c. 195	) REGULAR BRICK	MINIMAL TRADITIONAL	EARLY RANCH / SINGLE DWELLING	04	
179 W 100 SOUTH	С	0/1	c. 188	REGULAR BRICK ALUM./VINYL SIDING	POST-WWII: OTHER	OTHER RESIDENTIAL	04	
		1				SINGLE DWELLING		
186 W 100 SOUTH	С	0/0 1	c. 195 c. 1980	) STUCCO/PLASTER	LATE 20TH CENT:OTHER	EARLY RANCH / SINGLE DWELLING	04	

<sup>?=</sup>approximate addressEvaluation Codes: A=eligible/architecturally significant B=eligible C=ineligible/altered D=ineligible/out of period U=undetermined/lack of info X=demolished

**100 WEST** 



51-57 N 100 West D



68 N 100 West B



72 N 100 West A



75 N 100 West A



94 N 100 West A



94 N 100 West (garage)



111 N 100 West



111 N 100 West (side)



125 N 100 West A



144 N 100 West B



153 N 100 West B

(printout date:2004)

Address/ Property Name	Eval./ Ht	OutB N/C	Yr.(s) Built	Materials	Styles	Plan (Type)/ Orig. Use	Survey Year RLS/ILS/Gen	
51 N 100 WEST	D	0/0 1.5	c. 1995	ALUM./VINYL SIDING	LATE 20TH CENT:OTHER	DOUBLE HOUSE / MULTIPLE DWELLING	04	ADDRESS: 51-57 N
68 N 100 WEST	В	0/1 1	c. 1950	REGULAR BRICK	EARLY RANCH (GEN.)	EARLY RANCH / SINGLE DWELLING	04	
72 N 100 WEST	A	0/0	c. 1870	STUCCO/PLASTER	GREEK REVIVAL VICTORIAN: OTHER	CROSSWING	04	
HENRY AND ADA RAMPTON		1.5			VICTORIAN: OTHER	SINGLE DWELLING	93	
75 N 100 WEST	A	0/0	c. 1880	STUCCO/PLASTER	GREEK REVIVAL	TEMPLE FORM	04	REHAB STARTED FALL 1994
		1.5			VICTORIAN: OTHER	SINGLE DWELLING		
94 N 100 WEST	A	0/1	c. 1900	REGULAR BRICK STUCCO/PLASTER	VICTORIAN ECLECTIC	CENTRAL BLK W/ PROJ	04	3-CAR GARAGE
		1.5		ROCK-FACED CONC. B	LK	SINGLE DWELLING		
111 N 100 WEST	В	0/1	c. 1890	REGULAR BRICK	VICTORIAN ECLECTIC	OTHER RESIDENTIAL	04	
		1.5		STUCCO/PLASTER		SINGLE DWELLING		
125 N 100 WEST	A	0/1 1	c. 1890	STUCCO/PLASTER	VICTORIAN ECLECTIC	CROSSWING - HALF SINGLE DWELLING	04	
144 N 100 WEST	В	0/0 1	c. 1950	ALUM./VINYL SIDING	POST-WWII: OTHER	EARLY RANCH / SINGLE DWELLING	04	
153 N 100 WEST	В	0/1 1	c. 1945	ALUM./VINYL SIDING	ENGLISH COTTAGE	PERIOD COTTAGE SINGLE DWELLING	04	



170 N 100 West B



181 N 100 West B



195 N 100 West A



227 N 100 West



257 N 100 West A



293 N 100 West B



325 N 100 West B



339 N 100 West D



340 N 100 West B



365 N 100 West B



370 N 100 West B



393 N 100 West B

Address/		Eval./	OutB	Yr.		0.1	Plan (Type)/	Survey Year RLS/ILS/Gen	
Property Nam	e	Ht	N/C	Bui	Materials t	Styles	Orig. Use	KLS/ILS/Gen	NK Status
170 N	100 WEST	В	0/1	c. 1	955 STONE:OTHER/UNDEF CONCRETE BLOCK	POST-WWII: OTHER	EARLY RANCH /	04	
181 N	100 WEST	В	1 1/0	c. 1	920 ALUM./VINYL SIDING	VICTORIAN: OTHER GREEK REVIVAL	SINGLE DWELLING CROSSWING	04	
195 N	100 WEST	Α	1 0/1 1	c. 1	930 REGULAR BRICK	ENGLISH COTTAGE	SINGLE DWELLING PERIOD COTTAGE SINGLE DWELLING	04	
227 N	100 WEST	В	1/0	c. 1	940 REGULAR BRICK MULTI-COLOR BRICK WOOD:OTHER/UNDEF	PERIOD REVIVAL: OTHER	PERIOD COTTAGE	04	NEWER SIDE ADDITION
240 N	100 WEST	В	1 1/0	c. 1	955 REGULAR BRICK	EARLY RANCH (GEN.)	SINGLE DWELLING EARLY RANCH SINGLE DWELLING	04	RLS 04 PHOTO ON ERRATA SHEET
244 N	100 WEST	В	0/0	c. 1	955 REGULAR BRICK	EARLY RANCH (GEN)	EARLY RANCH WITH GAI		RLS 04 PHOTO ON ERRATA SHEET; GARAGE CONVERSION?
257 N	100 WEST	A	1 0/1	c. 1	910 REGULAR BRICK	BUNGALOW	SINGLE DWELLING BUNGALOW SINGLE DWELLING	04	
268 N	100 WEST	Α	0/1	c. 1	945 REGULAR BRICK	MINIMAL TRADITIONAL	WWII-ERA COTTAGE SINGLE DWELLING	04	RLS 04 PHOTO ON ERRATA SHEET
293 N	100 WEST	В	1/0	c. 1	895 ALUM./VINYL SIDING REGULAR BRICK	VICTORIAN ECLECTIC	CROSSWING	04	REAR FRAME ADN
			1				SINGLE DWELLING	93	
325 N	100 WEST	В	0/0	c. 1	940 ALUM./VINYL SIDING	20TH CENTURY: OTHER	OTHER RESIDENTIAL SINGLE DWELLING	04	
339 N	100 WEST	D	1/0	c. 1	960 REGULAR BRICK	POST-WWII: OTHER	OTHER LATE 20TH C.	04	
340 N	100 WEST	В	1/0	c. 1	959 REGULAR BRICK	RANCH/RAMBLER (GEN.)	SINGLE DWELLING RANCH WITH GARAGE SINGLE DWELLING	04	RANCH CONVERSION
365 N	100 WEST	В	1 0/1 1	c. 1	950 REGULAR BRICK	EARLY RANCH (GEN.)	EARLY RANCH / SINGLE DWELLING	04	
370 N	100 WEST	В	0/1 1	c. 1	950 REGULAR BRICK	EARLY RANCH (GEN.)	EARLY RANCH / SINGLE DWELLING	04	
390 N	100 WEST	В	0/0 1	c. 1	955 REGULAR BRICK	EARLY RANCH (GEN.)	DOUBLE HOUSE / MULTIPLE DWELLING		ADDRESS: 390-398 N; ALSO 83-95 W NORTH; PHOTO ON ERRATA SHEET
393 N	100 WEST	В	0/1	c. 1	895 REGULAR BRICK	VICTORIAN ECLECTIC	CROSSWING	04	NEWER PORCH COLS & POP-TOP ADDITION
			1.5				SINGLE DWELLING		



26 S 100 West A



56 S 100 West A



66 S 100 West B



105 S 100 West A



105 S 100 West (garage)



108 S 100 West B



136 S 100 West A



160 S 100 West B



190 S 100 West B



195 S 100 West A



206 S 100 West B



230 S 100 West A

					Ciun Siu	ie Historie i reservation e	JJice		
Address/ Property Nam	e	Eval./		Yr.(s)	Materials	Styles	Plan (Type)/ Orig. Use	Survey Year RLS/ILS/Gen	Comments/ NR Status
		Ht	N/C	Built					
26 S	100 WEST	A	1/1	c. 1945	REGULAR BRICK	PERIOD REVIVAL: OTHER MINIMAL TRADITIONAL	PERIOD COTTAGE	04	
			1			WINIWAL TRADITIONAL	SINGLE DWELLING		
56 S	100 WEST	A	0/1	c. 1935	REGULAR BRICK	ENGLISH TUDOR ENGLISH COTTAGE	PERIOD COTTAGE	04	
			1			brobbin commed	SINGLE DWELLING		
66 S	100 WEST	В	0/1 1	c. 1955	REGULAR BRICK	EARLY RANCH (GEN.)	EARLY RANCH / SINGLE DWELLING	04	
105 S	100 WEST	A	0/1	c. 1905	REGULAR BRICK	VICTORIAN: OTHER BUNGALOW	BUNGALOW	04	ROCK GARAGE
			1			BUNGALOW	SINGLE DWELLING		
108 S	100 WEST	В	1/0	c. 1925	REGULAR BRICK	BUNGALOW	BUNGALOW	04	
			1				SINGLE DWELLING		
136 S	100 WEST	A	1/0 1	c. 1910	REGULAR BRICK	BUNGALOW	BUNGALOW SINGLE DWELLING	04	
160 S	100 WEST	В	1/0	c. 1915	REGULAR BRICK	ARTS & CRAFTS BUNGALOW	BUNGALOW	. 04	CRAFTSMAN
			1			BONGALOW	SINGLE DWELLING		
190 S	100 WEST	В	0/0	c. 1920	REGULAR BRICK ALUM./VINYL SIDING	BUNGALOW	BUNGALOW	04	
			1				SINGLE DWELLING		
195 S	100 WEST	A	0/0	c. 1886	STUCCO/PLASTER	NEOCLASSICAL CLASSICAL: OTHER	CENTRAL PASSAGE	04	1929 REMODELING
CROSBY, JOI	IN AND MARY, H	OUSE	2	c. 1929			SINGLE DWELLING	93	
206 S	100 WEST	В	0/1 1	c. 1945	REGULAR BRICK	MINIMAL TRADITIONAL	WWII-ERA COTTAGE SINGLE DWELLING	04	
230 S	100 WEST	A	0/0	c. 1920	REGULAR BRICK	BUNGALOW PRAIRIE SCHOOL	BUNGALOW	04	
			1				SINGLE DWELLING		

?=approximate addressEvaluation Codes: A=eligible/architecturally significant B=eligible C=ineligible/altered D=ineligible/out of period U=undetermined/lack of info X=demolished



246 S 100 West A



296 S 100 West A



365 S 100 West A



254 S 100 West A



306 S 100 West B



380 S 100 West C



255 S 100 West D



307 S 100 West A



392 S 100 West B



276 S 100 West B



340 S 100 West A



395 S 100 West B

Address/		Eval./	OutB	Yı	:.(s)		St. L.	Plan (Type)/ Orig. Use	Survey Year RLS/ILS/Gen	
Property Nam	e	Ht	N/C	Βι	iilt	Materials	Styles	Orig. Use	RLS/ILS/Gen	NK Status
246 S	100 WEST	A	0/1	c.	1910	REGULAR BRICK	BUNGALOW VICTORIAN ECLECTIC	BUNGALOW	04	
			1					SINGLE DWELLING		
254 S	100 WEST	A	1/0	c.	1925	REGULAR BRICK STUCCO/PLASTER	BUNGALOW PRAIRIE SCHOOL	BUNGALOW	04	
255 S	100 WEST	D	1 0/0 2		2004	REGULAR BRICK	LATE 20TH CENT:OTHER	SINGLE DWELLING CENTRAL BLOCK WITH FIRE STATION	04	
276 S	100 WEST	В	0/1	c.	1880	ALUM./VINYL SIDING	BUNGALOW	HALL-PARLOR	04	
			1				CLASSICAL: OTHER	SINGLE DWELLING		
296 S	100 WEST	A	0/0	c.	1910	REGULAR BRICK SHINGLE SIDING	BUNGALOW	BUNGALOW	04	
			1			SHINGLE SIDING		SINGLE DWELLING		
306 S	100 WEST	В	0/1	c.	1890	REGULAR BRICK ALUM./VINYL SIDING	VICTORIAN ECLECTIC	CROSSWING	04	
			1			THE CITY OF THE CI		SINGLE DWELLING	93	
307 S	100 WEST	A	0/0	c.	1905	SHINGLE SIDING REGULAR BRICK	BUNGALOW VICTORIAN ECLECTIC	CENTRAL BLK W/ PROJ	04	
340 S	100 WEST	A	1.5 0/1 1	c.	1955	REGULAR BRICK	POST-WWII: OTHER	SINGLE DWELLING OTHER APT./HOTEL MULTIPLE DWELLING	04	4 UNITS
365 S	100 WEST	A	0/1 1	c.	1945	REGULAR BRICK	EARLY RANCH (GEN.)	EARLY RANCH / SINGLE DWELLING	04	
380 S	100 WEST	С	0/0 1	c.	1950	ALUM./VINYL SIDING	BUNGALOW	BUNGALOW SINGLE DWELLING	04	NEW SIDING & OTHER CHANGES
392 S	100 WEST	В	0/0	c.	1900	STONE:OTHER/UNDEF.	20TH CENTURY: OTHER	OTHER RESIDENTIAL	• •	BUNGALOW PORCH ON OLDER BUILDING?
			1				BUNGALOW	SINGLE DWELLING		BOEDING.
395 S	100 WEST	В	0/0	c.	1890	REGULAR BRICK	VICTORIAN ECLECTIC	CROSSWING	04	WINDOWS ALTERD
			1					SINGLE DWELLING		

#### BOUNTIFUL PLAT A RECONNAISSANCE LEVEL SURVEY Bountiful, Davis County, Utah - 2004



404 S 100 West Α



405 S 100 West D



444 S 100 West Α



445 S 100 West B

**200 EAST** 



480 S 100 West Α



409 E 150 North B





18 N 200 East C



38 N 200 East



64 N 200 East В



81 N 200 East В

Address/	Eval./	OutB	Yr.(s)	oun Si	ule Misioric I reservation C	Plan (Type)/	Survey Year	
Property Name	Ht	N/C	Built	Materials	Styles	Orig. Use	RLS/ILS/Gen	NR Status
		7,, 0						
404 S 100 WEST	A	0/1	c. 193	5 REGULAR BRICK MULTI-COLOR BRICK	ENGLISH COTTAGE	PERIOD COTTAGE	04	
		1		MODIT CODON DIGGI		SINGLE DWELLING		
405 S 100 WEST	D	0/0 2	c. 198	5 REGULAR BRICK	LATE 20TH CENT:OTHER	OTHER BUSINESS/OFFICE	04	
444 S 100 WEST	A	0/1	c. 194	0 SHINGLE SIDING	PERIOD REVIVAL: OTHER MINIMAL TRADITIONAL	WWII-ERA COTTAGE	04	
		1				SINGLE DWELLING		
445 S 100 WEST	В	0/0 1	c. 195	0 REGULAR BRICK	EARLY RANCH (GEN.)	EARLY RANCH / SINGLE DWELLING	04	
480 S 100 WEST	A	0/1 1	c. 195	0 REGULAR BRICK	EARLY RANCH (GEN.)	EARLY RANCH / SINGLE DWELLING	04	
409 E 150 NORTH	В	0/0 1	c. 195	9 REGULAR BRICK	RANCH/RAMBLER (GEN.)	RANCH WITH GARAGE SINGLE DWELLING	04	
18 N 200 EAST	C	0/0 1	c. 188	4 ALUM./VINYL SIDING	20TH CENTURY: OTHER	OTHER RESIDENTIAL SINGLE DWELLING	04 93	ORIGINALLY BRICK
38 N 200 EAST	В	0/0 1	c. 195	9 STRIATED BRICK	EARLY RANCH (GEN.)	EARLY RANCH / SINGLE DWELLING	04	
64 N 200 EAST	В	1/0 1	c. 194	6 ALUM./VINYL SIDING	MINIMAL TRADITIONAL	WWII-ERA COTTAGE SINGLE DWELLING	04	
81 N 200 EAST	В	0/0	c. 196	0 REGULAR BRICK STONE:OTHER/UNDEF	RANCH/RAMBLER (GEN.)	RANCH / RAMBLER	04	
		1		510NE.OTHER UNDER	•	SINGLE DWELLING		

<sup>?=</sup>approximate addressEvaluation Codes: A=eligible/architecturally significant B=eligible C=ineligible/altered D=ineligible/out of period U=undetermined/lack of info X=demolished



92 N 200 East A



95 N 200 East A



140 N 200 East B



147 N 200 East



164-166 N 200 East B



165 N 200 East A



195 N 200 East B



196 N 200 East B



207 N 200 East A



208 N 200 East A



245 N 200 East C



248 N 200 East B

Address/ Ev Property Name	al./	OutB	Yr.	(s)	Materials	Styles	Plan (Type)/ Orig. Use	Survey Year RLS/ILS/Gen	Comments/ NR Status
	Ht	N/C	Bui	lt	Training Training				
92 N 200 EAST	A	1/0	c. 1	872	REGULAR BRICK COBBLESTONE	GREEK REVIVAL VICTORIAN: OTHER	CROSSWING	04	
JAMES AND MARY DAY HOUSE		1			COBBBBSTONE	110101111111111111111111111111111111111	SINGLE DWELLING	93	
95 N 200 EAST	A	0/0	c. 1	875	STONE:OTHER/UNDEF.	CLASSICAL: OTHER GREEK REVIVAL	CENTRAL PASSAGE	04 91	
JOSEPH AND ALICE HOLBROOK		1.5					SINGLE DWELLING	93	
140 N 200 EAST	В	0/1 1	c. 1	959	STRIATED BRICK	EARLY RANCH (GEN.)	EARLY RANCH / SINGLE DWELLING	04	
147 N 200 EAST	С	1/0 1	c. 1	950	ALUM./VINYL SIDING	POST-WWII: OTHER	OTHER RESIDENTIAL SINGLE DWELLING	04	
164 N 200 EAST	В	0/1 1	c. 1	959	STRIATED BRICK	RANCH/RAMBLER (GEN.)	RANCH / RAMBLER SINGLE DWELLING	04	
165 N 200 EAST	A	0/1	c. 1	945	SHINGLE SIDING COBBLESTONE	EARLY RANCH (GEN.)	EARLY RANCH WITH	04	
		1			COBBLESTONE		SINGLE DWELLING		
195 N 200 EAST NAYLOR, ARTHUR, HSE	В	0/1 1	c. 1	1910	ALUM./VINYL SIDING	VICTORIAN: OTHER	OTHER RESIDENTIAL SINGLE DWELLING	04 86	
196 N 200 EAST JAMES GREEN HOUSE	В	0/1 1	c. 1	1890	REGULAR BRICK	VICTORIAN ECLECTIC	OTHER RESIDENTIAL SINGLE DWELLING	04 93	MAJOR BRICK ADDITION
207 N 200 EAST HAROLD AND CLARA HARRISON	Α	1/0 1.5	c. 1	1880	STUCCO/PLASTER	CLASSICAL: OTHER	CENTRAL PASSAGE SINGLE DWELLING	04 93	
208 N 200 EAST	A	0/1	c. 1	1894	STONE:OTHER/UNDEF.	VICTORIAN: OTHER CLASSICAL: OTHER	CENTRAL PASSAGE	04	
JOHN AND EMMA BURNINGHAM		1				CERIOSIONE. OTTES	SINGLE DWELLING	93	
245 N 200 EAST	С	1/0 1	<b>c</b> . 1	1920	ALUM./VINYL SIDING	20TH CENTURY: OTHER	OTHER RESIDENTIAL SINGLE DWELLING	04	
248 N 200 EAST	В	0/0	<b>c</b> . 1	1900	DROP/NOVELTY SIDING	VICTORIAN: OTHER GREEK REVIVAL	OTHER RESIDENTIAL	04	ATTACHED GARAGE
		1				OTCLUS TO TITLE	SINGLE DWELLING		

<sup>?=</sup>approximate addressEvaluation Codes: A=eligible/architecturally significant B=eligible C=ineligible/altered D=ineligible/out of period U=undetermined/lack of info X=demolished



269 N 200 East D



270 N 200 East B



290 N 200 East B



290 N 200 East (206 E 300 N)



295 N 200 East A



305 N 200 East B



306 N 200 East A



326 N 200 East B



345 N 200 East B



346 N 200 East B



357 N 200 East A



362-376 N 200 East B

Address/ Property Name	Eval./	OutB	Yr.(s)	Materials	Styles	Plan (Type)/ Orig. Use	Survey Year RLS/ILS/Gen	Comments/ NR Status
• •	Ht	N/C	Built					
269 N 200 EAST	D	0/0	c. 1970	REGULAR BRICK ALUM./VINYL SIDING	POST-WWII: OTHER	DOUBLE HOUSE /	04	
		1.5		ALUM./ VIIV I L SIDING		MULTIPLE DWELLING		
270 N 200 EAST	В	0/0 1.5	c. 1955	REGULAR BRICK	EARLY RANCH (GEN.)	EARLY RANCH WITH SINGLE DWELLING	04	
290 N 200 EAST	В	0/0 1	c. 1959	STONE VENEER	RANCH/RAMBLER (GEN.)	RANCH WITH GARAGE SINGLE DWELLING	04	
295 N 200 EAST	A	0/1 1.5	c. 1935	REGULAR BRICK	ENGLISH COTTAGE	PERIOD COTTAGE SINGLE DWELLING	04	
305 N 200 EAST	В	0/1 1	c. 1935	REGULAR BRICK	PERIOD REVIVAL: OTHER	PERIOD COTTAGE SINGLE DWELLING	04	
306 N 200 EAST	A	0/1 1	c. 1915	REGULAR BRICK	BUNGALOW	BUNGALOW SINGLE DWELLING	04	
326 N 200 EAST	В	0/1 1	c. 1955	REGULAR BRICK	EARLY RANCH (GEN.)	EARLY RANCH / SINGLE DWELLING	04	
345 N 200 EAST	В	0/1	c. 1940	ALUM./VINYL SIDING	MINIMAL TRADITIONAL	WWII-ERA COTTAGE	04	
		1				SINGLE DWELLING		
346 N 200 EAST	В	0/0 1	c. 1930	CLAPBOARD SIDING	20TH CENTURY: OTHER	OTHER RESIDENTIAL SINGLE DWELLING	04	
357 N 200 EAST	A	0/1	c. 1935	STUCCO/PLASTER	ENGLISH TUDOR ENGLISH COTTAGE	PERIOD COTTAGE	04	WAS BRICK?
		1			ENGLISH COITAGE	SINGLE DWELLING		
362 N 200 EAST	В	0/0 1	c. 1959	REGULAR BRICK	RANCH/RAMBLER (GEN.)	DOUBLE HOUSE / MULTIPLE DWELLING	04	ADDRESS: 363-376 N

# BOUNTIFUL PLAT A RECONNAISSANCE LEVEL SURVEY Bountiful, Davis County, Utah – 2004



411 N 200 East D



10 S 200 East B



20 S 200 East B



21 S 200 East B



45 S 200 East C



55 S 200 East B



80 S 200 East D



115 S 200 East D



144 S 200 East C



145 S 200 East A



145 S 200 East (alternate view)



150 S 200 East B

Address/ Property Name	Eval./	OutB	Yr.(s)	Materials	Styles	Plan (Type)/ Orig. Use	Survey Year RLS/ILS/Gen	
Troperty Ivame	Ht	N/C	Built		5. <b>,</b> (6.			
411 N 200 EAST	D	0/0 1.5	c. 1995	ALUM./VINYL SIDING	NEO-VICTORIAN	OTHER LATE 20TH C. SINGLE DWELLING	04	
10 S 200 EAST	В	0/1 1	c. 1950	STRIATED BRICK	EARLY RANCH (GEN.)	EARLY RANCH WITH SINGLE DWELLING	04	
20 S 200 EAST	В	0/1 1	c. 1950	REGULAR BRICK	EARLY RANCH (GEN.)	EARLY RANCH / SINGLE DWELLING	04	
21 S 200 EAST	В	0/0 1	c. 1950	STRIATED BRICK	EARLY RANCH (GEN.)	DOUBLE HOUSE / MULTIPLE DWELLING	04	DUPLEX
45 S 200 EAST	С	0/0	1927	CLAPBOARD SIDING	20TH CENTURY: OTHER	OTHER RESIDENTIAL		ATTACHED GARAGE & OTHER CHANGES IN THE 1970s; FRONT YARD IS PLAYGROUND
		1	c. 1970			SINGLE DWELLING		
55 S 200 EAST	В	0/0 1	c. 1950	REGULAR BRICK	MINIMAL TRADITIONAL	WWII-ERA COTTAGE SINGLE DWELLING	04	GARAGE BELOW GRADE
80 S 200 EAST	D	0/0 1.5	c. 2000	ALUM./VINYL SIDING	NEO-VICTORIAN	OTHER LATE 20TH C. SINGLE DWELLING	04	
115 S 200 EAST	D	0/0 1	c. 1965	REGULAR BRICK	RANCH/RAMBLER (GEN.)	RANCH WITH GARAGE SINGLE DWELLING	04	
144 S 200 EAST	C	0/0	c. 1915	ALUM./VINYL SIDING	20TH CENTURY: OTHER	OTHER RESIDENTIAL	04	NEW SIDING & WINDOWS
		1	c. 1990		LATE 20TH CENT:OTHER	SINGLE DWELLING		
145 S 200 EAST	A	0/0	c. 1891	REGULAR BRICK	VICTORIAN ECLECTIC	CROSSWING	04	PORCH CHANGED
WILLEY, JED, HOUSE		1				SINGLE DWELLING	93	
150 S 200 EAST	В	1/0 1	c. 1950	ASBESTOS SIDING	MINIMAL TRADITIONAL	WWII-ERA COTTAGE SINGLE DWELLING	04	



155 S 200 East C



195 S 200 East B



203 S 200 East C



230 S 200 East B



249 S 200 East C



253 S 200 East A



257 S 200 East C



307 S 200 East A



325 S 200 East (rear) D



330 S 200 East B



345 S 200 East B



355 S 200 East C

Address/ Property Nam	e	Eval./			r.(s)	Materials	Styles	Plan (Type)/ Orig. Use	Survey Year RLS/ILS/Gen	
		Ht	N/C	В	uilt					
155 S	200 EAST	C	0/1	c.	1925	ALUM./VINYL SIDING	20TH CENTURY: OTHER ARTS & CRAFTS	OTHER RESIDENTIAL	04	
195 S	200 EAST	В	1 2/0	c.	1905	REGULAR BRICK	BUNGALOW	SINGLE DWELLING BUNGALOW	04	
			1				VICTORIAN: OTHER	SINGLE DWELLING		
203 S	200 EAST	С	1/0 1.5	c.	1920	STUCCO/PLASTER	20TH CENTURY: OTHER	CROSSWING SINGLE DWELLING	04	NEW ROOF & OTHER CHANGES
230 S	200 EAST	В	0/1 1	c.	1955	STRIATED BRICK	RANCH/RAMBLER (GEN.)	EARLY RANCH / SINGLE DWELLING	04	
249 S	200 EAST	С	0/1	c.	1900	REGULAR BRICK	POST-WWII: OTHER	HALL-PARLOR	04	LATER BRICK ADDITION
			1			ALUM./VINYL SIDING	PERIOD REVIVAL: OTHER	SINGLE DWELLING		
253 S	200 EAST	A	0/0	c.	1880	DROP/NOVELTY SIDING		SINGLE CELL	04	
IDONA CROS	BY HOUSE		1			ALUM./VINYL SIDING	VICTORIAN: OTHER	SINGLE DWELLING	93	
257 S	200 EAST	С	2/0	c.	1925	ALUM./VINYL SIDING	BUNGALOW	BUNGALOW		COLS. SALVAGED & WINDOWS CHANGED
			1					SINGLE DWELLING		CHANGED
307 S	200 EAST	A	0/1	C.	1910	SHINGLE SIDING	BUNGALOW	BUNGALOW	04	
			1			REGULAR BRICK		SINGLE DWELLING		
? 325 S	200 EAST	D	0/0	c.	2000	REGULAR BRICK	LATE 20TH CENT:OTHER	DOUBLE HOUSE /	04	BEHIND 345 S
330 S	200 EAST	В	2 1/1 1	c.	1930	ALUM./VINYL SIDING STRIATED BRICK	ENGLISH COTTAGE	MULTIPLE DWELLING PERIOD COTTAGE SINGLE DWELLING	04	
345 S	200 EAST	В	0/0	c.	1920	STUCCO/PLASTER	BUNGALOW	BUNGALOW	04	
			1				VICTORIAN: OTHER	SINGLE DWELLING		
355 S	200 EAST	С	1/0	c.	1925	ALUM./VINYL SIDING	BUNGALOW	BUNGALOW	04	PORCH ENCLOSED
		1			STONE VENEER		SINGLE DWELLING			
?=approximate	addressEvaluation	Codes: A	A=eligib	le/aı	chitect	turally significant B=eligible	le C=ineligible/altered D=ineligible	gible/out of period U=undetern	nined/lack of inf	o X=demolished



356 S 200 East



373 S 200 East В



396 S 200 East



407 S 200 East C

200 NORTH



435 S 200 East В



469 S 200 East Α





? 475 S 200 East



126 E 200 North В



133 E 200 North



145 E 200 North В



146 E 200 North C

Address/ Property Nan	ne	Eval./ Ht	OutB N/C	Yr.(	Materials	Styles	Plan (Type)/ Orig. Use	Survey Year RLS/ILS/Gen	Comments/ NR Status
356 S	200 EAST	В	0/1 1.5	c. 19	940 ASBESTOS SIDING	BUNGALOW	BUNGALOW SINGLE DWELLING	04	TRANSITIONAL BUNGALOW
373 S	200 EAST	В	1/0 1	c. 19	930 ALUM./VINYL SIDING	PERIOD REVIVAL: OTHER	PERIOD COTTAGE SINGLE DWELLING	04	
396 S	200 EAST	В	0/0 1	c. 19	950 REGULAR BRICK	RANCH/RAMBLER (GEN.)	DOUBLE HOUSE / MULTIPLE DWELLING		DUPLEX ADDRESS ALSO 195 E 400 SOUTH
407 S	200 EAST	С	0/1 1	c. 19	930 ALUM./VINYL SIDING	LATE 20TH CENT:OTHER	OTHER RESIDENTIAL SINGLE DWELLING		NEW SIDING, WINDOWS & OTHER CHANGES
435 S	200 EAST	В	0/0 1	c. 19	955 STRIATED BRICK	RANCH/RAMBLER (GEN.)	RANCH WITH GARAGE SINGLE DWELLING	04	NEW PORCH
469 S	200 EAST	A	0/0 1	c. 19	950 STRIATED BRICK	EARLY RANCH (GEN.)	EARLY RANCH WITH SINGLE DWELLING	04	
? 475 S	200 EAST	В	1/0 1	c. 18	890 REGULAR BRICK	VICTORIAN ECLECTIC	FOURSQUARE (BOX) SINGLE DWELLING	04	
126 E	200 NORTH	В	0/1 1	c. 19	955 STRIATED BRICK	RANCH/RAMBLER (GEN.)	RANCH / RAMBLER SINGLE DWELLING	04	
133 E	200 NORTH	В	0/0 1	c. 19	950 STRIATED BRICK	RANCH/RAMBLER (GEN.)	RANCH WITH GARAGE SINGLE DWELLING	04	•
145 E	200 NORTH	В	0/1 1	c. 19	950 STRIATED BRICK	EARLY RANCH (GEN.)	EARLY RANCH / SINGLE DWELLING	04	
146 E	200 NORTH	С	1/1 1	c. 19	P15 ROCK-FACED CONC. B. ALUM./VINYL SIDING	LKBUNGALOW	BUNGALOW SINGLE DWELLING	04	NEW SIDING



151-159 E 200 North



152 E 200 North A



165 E 200 North B



168 E 200 North B



184 E 200 North D



191 E 200 North C



225 E 200 North C



234 E 200 North B



235 E 200 North B



245 E 200 North C



246 E 200 North B



255 E 200 North C

Address/ Property Name	Eval./	OutB	Yr.(s)	Materials	Styles	Plan (Type)/ Orig. Use	Survey Year RLS/ILS/Gen	
	Ht	N/C	Built					
151 E 200 NO	ORTH B	0/1 1	c. 1955	STRIATED BRICK	EARLY RANCH (GEN.)	DOUBLE HOUSE / MULTIPLE DWELLING	04	ADDRESS: 151-159 E
152 E 200 NO	ORTH A	0/0 1	c. 1950	STRIATED BRICK	EARLY RANCH (GEN.)	EARLY RANCH WITH SINGLE DWELLING	04	
165 E 200 NO	ORTH B	0/1 1	c. 1945	ALUM./VINYL SIDING	EARLY RANCH (GEN.)	WWII-ERA COTTAGE SINGLE DWELLING	04	
168 E 200 NO	ORTH B	0/1	c. 1955	SHIP-LAP SIDING REGULAR BRICK	MINIMAL TRADITIONAL	WWII-ERA COTTAGE	04	
		1				SINGLE DWELLING		
184 E 200 NO	ORTH D	0/0 1.5	c. 1995	ALUM./VINYL SIDING	LATE 20TH CENT:OTHER	OTHER LATE 20TH C. SINGLE DWELLING	04	
191 E 200 NO	ORTH C	1/0	c. 1940	ALUM./VINYL SIDING	POST-WWII: OTHER	OTHER RESIDENTIAL	04	
		1			LATE 20TH CENT:OTHER	SINGLE DWELLING		
225 E 200 NO	ORTH C	1/0 1	c. 1945	ALUM./VINYL SIDING	MINIMAL TRADITIONAL	WWII-ERA COTTAGE SINGLE DWELLING	04	NEWER SIDING
234 E 200 NO	ORTH B	0/0 1	c. 1959	REGULAR BRICK	EARLY RANCH (GEN.)	EARLY RANCH / SINGLE DWELLING	04	
235 E 200 NO	ORTH B	0/1 1	c. 1930	STUCCO/PLASTER	PERIOD REVIVAL: OTHER	OTHER RESIDENTIAL SINGLE DWELLING	04	
245 E 200 No	ORTH C	1/0	c. 1945	REGULAR BRICK	MINIMAL TRADITIONAL	WWII-ERA COTTAGE	04	PIGGY-BACK ADDITION
		1		ALUM./VINYL SIDING		SINGLE DWELLING		
246 E 200 NO	ORTH B	0/1 1	c. 1950	STRIATED BRICK	EARLY RANCH (GEN.)	EARLY RANCH / SINGLE DWELLING	04	
255 E 200 NO	ORTH C	0/1	c. 1900	ALUM./VINYL SIDING	VICTORIAN: OTHER	RECTANGULAR BLOCK	04	COM
		1		REGULAR BRICK		SINGLE DWELLING		

<sup>?=</sup>approximate addressEvaluation Codes: A=eligible/architecturally significant B=eligible C=ineligible/altered D=ineligible/out of period U=undetermined/lack of info X=demolished



258 E 200 North C



264 E 200 North B



270 E 200 North B



275 E 200 North



291 E 200 North B



298 E 200 North B



315-321 E 200 North C



340 E 200 North



345 E 200 North B



370 E 200 North B



371 E 200 North B



387 E 200 North A

Address/ Property Nam		cval./	OutB	Y	r.(s)	Materials	Styles	Plan (Type)/ Orig. Use	Survey Year RLS/ILS/Gen	
Froperty Nam	ic	Ht	N/C	В	Built	Materials	Styles	origi coe		
258 E	200 NORTH	C	0/0	c.	1950	ROCK-FACED BRICK ALUM./VINYL SIDING	EARLY RANCH (GEN.)	EARLY RANCH /	04	FAÇADE CHANGES & NEW SIDING
			1			ALOWA VICED OIDING		SINGLE DWELLING		
264 E	200 NORTH	В	2/0 1	c.	1955	REGULAR BRICK	EARLY RANCH (GEN.)	EARLY RANCH / SINGLE DWELLING	04	
270 E	200 NORTH	В	1/0 1	c.	1945	ALUM./VINYL SIDING	MINIMAL TRADITIONAL	WWII-ERA COTTAGE SINGLE DWELLING	04	
275 E	200 NORTH	A	0/0	c.	1955	ROCK-FACED BRICK ROMAN BRICK	RANCH/RAMBLER (GEN.)	OTHER APT./HOTEL	04	8 UNITS
			1.5			ROWAN BRICK		MULTIPLE DWELLING		
291 E	200 NORTH	В	1/0	c.	1880	REGULAR BRICK	CLASSICAL: OTHER	DOUBLE CELL		STONE WITH BRICK STRINGCOURSE; POP-TOP
						COBBLESTONE ALUM./VINYL SIDING	VICTORIAN: OTHER			ADDITION
HENRY AND	SARAH HARRISON		1.5			THOM, THE SIDE OF		SINGLE DWELLING	93	
298 E	200 NORTH	В	0/0	c.	1865	STUCCO/PLASTER	VICTORIAN ECLECTIC GREEK REVIVAL	HALL-PARLOR	04	FANCY CORNICE
HART, SAMU	JEL AND SARAH,		1					SINGLE DWELLING	93	
315 E	200 NORTH	С	1/0	c.	1955	REGULAR BRICK	RANCH/RAMBLER (GEN.)	DOUBLE HOUSE /	04	NEW SIDING & GARAGE; ADDRESS: 315-321 E
			1			ALUM./VINYL SIDING		MULTIPLE DWELLING		
340 E	200 NORTH	В	0/1 1	c.	1945	STRIATED BRICK	MINIMAL TRADITIONAL	WWII-ERA COTTAGE SINGLE DWELLING	04	NOW DUPLEX
345 E	200 NORTH	В	0/1 1	c.	1950	ALUM./VINYL SIDING	EARLY RANCH (GEN.)	EARLY RANCH / SINGLE DWELLING	04	
370 E	200 NORTH	В	0/0	c.	1955	REGULAR BRICK	RANCH/RAMBLER (GEN.) 20TH CENTURY: OTHER	OTHER APT./HOTEL	04	TRIPLEX
371 E	200 NORTH	В	1 0/0	c.	1940	CONCRETE BLOCK ASBESTOS SIDING	20TH CENTURY: OTHER	MULTIPLE DWELLING OTHER RESIDENTIAL	04	
387 E	200 NORTH	A	1 0/0 1	c.	1895	REGULAR BRICK	VICTORIAN ECLECTIC	SINGLE DWELLING CROSSWING SINGLE DWELLING	04	NOW OFFICE

<sup>?=</sup>approximate addressEvaluation Codes: A=eligible/architecturally significant B=eligible C=ineligible/altered D=ineligible/out of period U=undetermined/lack of info X=demolished



392 E 200 North A



35 W 200 North D



? 50 W 200 North D



57-75 W 200 North B



? 70 W 200 North D



? 80 W 200 North D



92 W 200 North B



93 W 200 North B



94-98 W 200 North



106 W 200 North B



106 W 200 North (addition)



135 W 200 North B

Address/ Property Name	Eval./ Ou		Yr.(s) Built	Materials	Styles	Plan (Type)/ Orig. Use	Survey Year RLS/ILS/Gen	Comments/ NR Status
392 E 200 NORTH	A 0/	1 0	c. 1895	REGULAR BRICK	VICTORIAN ECLECTIC	CROSSWING SINGLE DWELLING	04	
35 W 200 NORTH	D 0/0	0 0	c. 1970	CONCRETE BLOCK	OTHER/UNCLEAR STYLE	COMM./INDUSTRIAL BUSINESS/OFFICE	04	
? 50 W 200 NORTH	D 0/0	0	2004	STUCCO/PLASTER	LATE 20TH CENT:OTHER	ROW HOUSE MULTIPLE DWELLING	04	CONSTRUCTION IN PROGRESS
57 W 200 NORTH	В 0/0	0 0	c. 1940	CONCRETE BLOCK	20TH CENTURY: OTHER	OTHER RESIDENTIAL	04	ATTACHED TO WARHOUSE AT 75
	1					SINGLE DWELLING		W 200 NORTH
? 70 W 200 NORTH	D 0/0	0	2004	REGULAR BRICK	LATE 20TH CENT:OTHER	COMMERCIAL COURT COMMERCIAL (GEN.)	04	CONSTRUCTION IN PROGRESS
? 75 W 200 NORTH	D 0/	0 0	. 1960	CONCRETE BLOCK	OTHER/UNCLEAR STYLE	COMM./INDUSTRIAL		ATTACHED TO HOUSE AT 57 W 200 NORTH
	1					WAREHOUSE		200 NORTH
? 80 W 200 NORTH	D 0/0 2	0	2004	STUCCO/PLASTER	LATE 20TH CENT:OTHER	ROW HOUSE MULTIPLE DWELLING	04	CONSTRUCTION IN PROGRESS
92 W 200 NORTH	B 0/0	0 0	c. 1945	ALUM./VINYL SIDING	MINIMAL TRADITIONAL	WWII-ERA COTTAGE SINGLE DWELLING	04	
93 W 200 NORTH	B 0/	1 (	c. 1950	ALUM./VINYL SIDING	MINIMAL TRADITIONAL	WWII-ERA COTTAGE SINGLE DWELLING	04	
94 W 200 NORTH	В 0/0	0 0	. 1955	ROMAN BRICK	MODERN: OTHER	1-PART BLOCK		ADDRESS: 94-98 W; NOW STATE FARM OFFICE
	1			ROCK-FACED BRICK		BUSINESS/OFFICE		Thur of to
106 W 200 NORTH	B 0/0	0 0	. 1870	REGULAR BRICK	CLASSICAL: OTHER VICTORIAN: OTHER	HALL-PARLOR	04	BRICK ADDITION ON SIDE
	1				TOTORIN. OTHER	SINGLE DWELLING	93	
135 W 200 NORTH	B 0/	1 0	. 1945	ALUM./VINYL SIDING	MINIMAL TRADITIONAL	WWII-ERA COTTAGE SINGLE DWELLING	04	

<sup>?=</sup>approximate addressEvaluation Codes: A=eligible/architecturally significant B=eligible C=ineligible/altered D=ineligible/out of period U=undetermined/lack of info X=demolished



138 W 200 North B



144 W 200 North B



145 W 200 North B



148-154 W 200 North B



155 W 200 North B



162-168 W 200 North B



165 W 200 North D



167 W 200 North D



172 W 200 North A



175 W 200 North C



185 W 200 North



192-A W 200 North D

Address/	Eval./	OutB	Yr.(s)			Plan (Type)/		· Comments/
Property Name	Ht	N/C	Built	Materials	Styles	Orig. Use	RLS/ILS/Gen	NR Status
	п	14/0	Duni					
138 W 200 NORTH	В	0/1 1	c. 1945	ALUM./VINYL SIDING	MINIMAL TRADITIONAL	WWII-ERA COTTAGE SINGLE DWELLING	04	
144 W 200 NORTH	В	0/1	c. 1930	ASBESTOS SIDING	COLONIAL REVIVAL PERIOD REVIVAL: OTHER	PERIOD COTTAGE SINGLE DWELLING	04	NICE WINDOWS
145 W 200 NORTH	В	0/1 1	c. 1945	ASBESTOS SIDING	MINIMAL TRADITIONAL	WWII-ERA COTTAGE SINGLE DWELLING	04	
148 W 200 NORTH	В	0/0	c. 1959	STRIATED BRICK	RANCH/RAMBLER (GEN.)	BOXCAR APT. MULTIPLE DWELLING	04	ADDRESS: 148-154 W, 4 UNITS; SITED ON ANGLE
155 W 200 NORTH	В	0/0	c. 1950	ALUM./VINYL SIDING	EARLY RANCH (GEN.)	EARLY RANCH WITH SINGLE DWELLING	04	GARAGE CONVERSION?
162 W 200 NORTH	В	0/0	c. 1959	STRIATED BRICK	RANCH/RAMBLER (GEN.)	BOXCAR APT. MULTIPLE DWELLING	04	ADDRESS: 162-168 W, 4 UNITS; SITED ON ANGLE
165 W 200 NORTH	D	0/0	c. 1980	REGULAR BRICK	NEO-COLONIAL	OTHER APT./HOTEL MULTIPLE DWELLING	04	4 UNITS
167 W 200 NORTH	D	0/0 2	c. 1980	REGULAR BRICK	NEO-COLONIAL	OTHER APT./HOTEL MULTIPLE DWELLING	04	
172 W 200 NORTH	A	1/0 1	c. 1910	REGULAR BRICK	BUNGALOW	BUNGALOW SINGLE DWELLING	04	
175 W 200 NORTH	С	0/1 1	c. 1955	ALUM./VINYL SIDING	EARLY RANCH (GEN.)	EARLY RANCH / SINGLE DWELLING	04	REAR ADDITION; NEWER
185 W 200 NORTH	В	1/0	c. 1945	CLAPBOARD SIDING ASBESTOS SIDING ALUM./VINYL SIDING	MINIMAL TRADITIONAL	WWII-ERA COTTAGE	04	NEW SIDING IN PROGRESS 2004
		1		INDUITA THE INDUITED		SINGLE DWELLING		
192 W 200 NORTH	D	0/0 2.5	c. 1980	REGULAR BRICK	NEO-COLONIAL	OTHER APT./HOTEL MULTIPLE DWELLING	04	6 UNITS; ADDRESS 192-A

?=approximate addressEvaluation Codes: A=eligible/architecturally significant B=eligible C=ineligible/altered D=ineligible/out of period U=undetermined/lack of info X=demolished



192-B W 200 North D



195 W 200 North C



75 E 200 South A



75 E 200 South (rear)



115 E 200 South A



200 SOUTH

131 E 200 South B



141 E 200 South



150 E 200 South B



155 E 200 South B



160 E 200 South A



160 E 200 South (garage)

Address/ Property Name	Eval./ OutB Yr.(s  Ht N/C Built	Materials	Styles	Plan (Type)/ Orig. Use	Survey Year RLS/ILS/Ger	r Comments/ 1 NR Status
? 192 W 200 NORTH	D 0/0 c. 19	980 REGULAR BRICK	NEO-COLONIAL	OTHER APT./HOTEL MULTIPLE DWELLING	04	4 UNITS; ADDRESS 192-B
195 W 200 NORTH	C 1/0 c. 19 1.5 c. 198	945 ALUM./VINYL SIDING 80	MINIMAL TRADITIONAL	WWII-ERA COTTAGE SINGLE DWELLING	04	POP-TOP ADDITION
75 E 200 SOUTH STOKER SCHOOL	A 3/0 19	904 REGULAR BRICK	VICTORIAN ECLECTIC	SCHOOL BLOCK SCHOOL	04 86	NOW U OF U EXTENSION
115 E 200 SOUTH	A 0/0 c. 19	955 STRIATED BRICK	EARLY RANCH (GEN.) RANCH/RAMBLER (GEN.)	RANCH WITH GARAGE SINGLE DWELLING	04	
131 E 200 SOUTH	B 0/1 c. 19	945 ALUM./VINYL SIDING	MINIMAL TRADITIONAL	WWII-ERA COTTAGE SINGLE DWELLING	04	
141 E 200 SOUTH	B 0/0 c. 19	950 STRIATED BRICK	EARLY RANCH (GEN.)	EARLY RANCH / SINGLE DWELLING	04	
150 E 200 SOUTH	B 0/1 c. 19	955 STRIATED BRICK	EARLY RANCH (GEN.)	EARLY RANCH / SINGLE DWELLING	04	
155 E 200 SOUTH	B 0/1 c. 19	945 ALUM./VINYL SIDING	MINIMAL TRADITIONAL	WWII-ERA COTTAGE SINGLE DWELLING	04	
160 E 200 SOUTH	A 1/1 c. 19	950 STRIATED BRICK	EARLY RANCH (GEN.)	EARLY RANCH / SINGLE DWELLING	04	GREAT DOUBLE GARAGE



165 E 200 South B



175 E 200 South B



178 E 200 South B



190 E 200 South



195 E 200 South C



225-227 E 200 South B



232 E 200 South C



245-253 E 200 South



254-258 E 200 South B



268 E 200 South D



275 E 200 South A



276 E 200 South D

Address/ Property Name	Eval./	OutB N/C	Yr Bu		Materials	Styles	Plan (Type)/ Orig. Use	Survey Year RLS/ILS/Gen	
165 E 200 SOUTH	В	0/1 1	c.	1945	ALUM./VINYL SIDING	MINIMAL TRADITIONAL	WWII-ERA COTTAGE SINGLE DWELLING	04	
175 E 200 SOUTH	В	0/1 1	c.	1945	ALUM./VINYL SIDING	MINIMAL TRADITIONAL	WWII-ERA COTTAGE SINGLE DWELLING	04	
178 E 200 SOUTH	В	0/1 1	c.	1945	SHINGLE SIDING	MINIMAL TRADITIONAL	WWII-ERA COTTAGE SINGLE DWELLING	04	
190 E 200 SOUTH	В	1/0 1	c.	1945	ALUM./VINYL SIDING	MINIMAL TRADITIONAL	WWII-ERA COTTAGE SINGLE DWELLING	04	
195 E 200 SOUTH	С	0/1	c.		ALUM./VINYL SIDING STONE VENEER	MINIMAL TRADITIONAL	WWII-ERA COTTAGE SINGLE DWELLING	04	NEWER VENEERS
225 E 200 SOUTH	В	0/2 1	c.	1955	STRIATED BRICK	RANCH/RAMBLER (GEN.)	DOUBLE HOUSE / MULTIPLE DWELLING	04	ADDRESS: 225-227 E
232 E 200 SOUTH	С	0/0	c.	1955	ALUM./VINYL SIDING	RANCH/RAMBLER (GEN.) MINIMAL TRADITIONAL	RANCH WITH GARAGE SINGLE DWELLING	04	NEW SIDING & OTHER CHANGES
245 E 200 SOUTH	С	1/0	c.	1955	STRIATED BRICK	POST-WWII: OTHER	OTHER APT./HOTEL MULTIPLE DWELLING	04	NEW ROOF?; ADDRESS: 245-253 E
258 E 200 SOUTH	В	0/1	c.	1950	ALUM./VINYL SIDING	EARLY RANCH (GEN.)	EARLY RANCH / SINGLE DWELLING		NOW TRIPLEX; ADDRESS ALSO 254 E
268 E 200 SOUTH	D	0/0 1	c.	1965	REGULAR BRICK	POST-WWII: OTHER	OTHER LATE 20TH C. SINGLE DWELLING	04	ADDRESS ALSO 266 E
275 E 200 SOUTH	A	0/0	c.	1900	DROP/NOVELTY SIDING	G PERIOD REVIVAL: OTHER	HALL-PARLOR		PERIOD REVIVAL UPDATE; COBBLESTONE CHIMNEY
		1			COBBLESTONE	VICTORIAN: OTHER	SINGLE DWELLING		
276 E 200 SOUTH	D	0/0 1	c.	1965	ALUM./VINYL SIDING	RANCH/RAMBLER (GEN.)	RANCH WITH GARAGE SINGLE DWELLING	04	

?=approximate addressEvaluation Codes: A=eligible/architecturally significant B=eligible C=ineligible/altered D=ineligible/out of period U=undetermined/lack of info X=demolished



341 E 200 South



355 E 200 South B



360 E 200 South D



383 E 200 South B



45 W 200 South D



46 W 200 South D



52 W 200 South D



65 W 200 South X



126 W 200 South A



135 W 200 South B



139 W 200 South B



140 W 200 South A

							ie minorie i reservation o		O . W	Commental
Address/	Eval./	/ O	utB	Yr.	.(s)	Materials	Styles	Plan (Type)/ Orig. Use	Survey Year RLS/ILS/Gen	
Property Name	Ht	t i	N/C	Bu	ilt	Matchais	Styles	Orig. Osc	KES/IES/GCI	THE SHIELD
341 E 200 S	SOUTH B	1	/0	c.	1950	STRIATED BRICK	EARLY RANCH (GEN.)	EARLY RANCH / SINGLE DWELLING	04	NEWER BAY
355 E 200 S	SOUTH B	0	)/0	c.	1950	STRIATED BRICK	EARLY RANCH (GEN.)	EARLY RANCH WITH SINGLE DWELLING	04	
360 E 200 S	SOUTH D	0		c.	1965	REGULAR BRICK	POST-WWII: OTHER	ROW HOUSE MULTIPLE DWELLING	04	
383 E 200 S	SOUTH B	1	)/0	c.	1950	STRIATED BRICK	EARLY RANCH (GEN.)	EARLY RANCH WITH SINGLE DWELLING	04	
45 W 200 S	SOUTH D	3		c.	1980	REGULAR BRICK	OTHER/UNCLEAR STYLE	COMM./INDUSTRIAL BUSINESS/OFFICE	04	
46 W 200 S	SOUTH D	1	)/0	c.	1995	REGULAR BRICK	NEO-COLONIAL	OTHER MEETING HALL	04	
52 W 200 S	SOUTH D		•	c.	1999	REGULAR BRICK ALUM./VINYL SIDING	NEO-COLONIAL	OTHER	04	AMERICAN LEGION
		1						MEETING HALL		
65 W 200 S	SOUTH X	2		c.	1975	REGULAR BRICK	MODERN: OTHER	OTHER FIRE STATION	04	
126 W 200 S	SOUTH A	1		c.	1945	REGULAR BRICK	MINIMAL TRADITIONAL	WWII-ERA COTTAGE SINGLE DWELLING	04	
135 W 200 S	SOUTH B	. (	)/1	c.	1945	REGULAR BRICK	ENGLISH COTTAGE	PERIOD COTTAGE		NEWER DORMERS & ATTACHED GARAGE
		1					MINIMAL TRADITIONAL	SINGLE DWELLING		O/Marob
139 W 200 S	SOUTH B	1		c.	1945	REGULAR BRICK	MINIMAL TRADITIONAL	WWII-ERA COTTAGE SINGLE DWELLING	04	CARPORT NEWER
140 W 200 S	SOUTH A	. (	)/0	c.	1940	REGULAR BRICK	PERIOD REVIVAL: OTHER COLONIAL REVIVAL	PERIOD COTTAGE	04	
		1						SINGLE DWELLING		



146 W 200 South



147 W 200 South



156 W 200 South В



157-161 W 200 South D

**200 WEST** 



165 W 200 South Α



166 W 200 South C



? 185 W 200 South



? 75 N 200 West B (rear)



25 N 200 West D



48 N 200 West D



68-74 N 200 West D

(printout date:2004)

Address/ Property Name	Eval./ OutE		Materials	Styles	Plan (Type)/ Orig. Use	Survey Yea RLS/ILS/Ge	r Comments/ n NR Status
146 W 200 SOUTH	B 0/1	c. 1945	CLAPBOARD SIDING	ENGLISH COTTAGE	PERIOD COTTAGE	04	NEWER FLAT-TOP GARAGE
	1.5				SINGLE DWELLING		
147 W 200 SOUTH	A 1/0	c. 1925	REGULAR BRICK	BUNGALOW PRAIRIE SCHOOL	BUNGALOW	04	
	1				SINGLE DWELLING		
156 W 200 SOUTH	B 0/0	c. 1945	REGULAR BRICK	ENGLISH COTTAGE MINIMAL TRADITIONAL	PERIOD COTTAGE	04	WINDOWS ALTERED
	1			WIN WILL THE DITTO WE	SINGLE DWELLING		
157 W 200 SOUTH	D 0/0	c. 1970	REGULAR BRICK	LATE 20TH CENT:OTHER	DOUBLE HOUSE /	04	NEWER CARPORT; ADDRESS: 157- 161 W
	1				MULTIPLE DWELLING		
165 W 200 SOUTH	A 0/1	c. 1935	REGULAR BRICK	ENGLISH COTTAGE	PERIOD COTTAGE SINGLE DWELLING	04	
166 W 200 SOUTH	C 0/0	c. 1920 c. 1965	ROMAN BRICK	BUNGALOW	BUNGALOW SINGLE DWELLING	04	FRONT ADDITION
? 185 W 200 SOUTH	C 0/0		ALUM./VINYL SIDING	OTHER/UNCLEAR STYLE	OTHER	04	ALTERED; NOW VACANT; BOX FACTORY?
	1.5	c. 1980	DROP/NOVELTY SIDIN REGULAR BRICK	G	BUSINESS/OFFICE		
25 N 200 WEST	D 0/0 1	c. 1980	STUCCO/PLASTER	LATE 20TH CENT:OTHER	SERVICE BAY/BUSINESS BUSINESS/OFFICE	04	
48 N 200 WEST	D 1/0 1	c. 1965	REGULAR BRICK	RANCH/RAMBLER (GEN.)	RANCH / RAMBLER SINGLE DWELLING	04	
64 N 200 WEST	D 0/0 1	c. 1965	REGULAR BRICK	RANCH/RAMBLER (GEN.)	DOUBLE HOUSE / MULTIPLE DWELLING	04	ADDRESS: 68-74 N
? 75 N 200 WEST	B 0/0 1	c. 1940	) CONCRETE BLOCK	OTHER/UNCLEAR STYLE	COMM./INDUSTRIAL BUSINESS/OFFICE	04	REAR OF FEED MILL

<sup>?=</sup>approximate addressEvaluation Codes: A=eligible/architecturally significant B=eligible C=ineligible/altered D=ineligible/out of period U=undetermined/lack of info X=demolished



85 N 200 West B



90-96 N 200 West D



125 N 200 West D



140-142 N 200 West D



181 N 200 West D



200 N 200 West D



? 295 N 200 West A (rear)



299 N 200 West D



305 N 200 West D



315 N 200 West A



315 N 200 West (rear)



365 N 200 West D

Address/ Property Name	Eval./	OutB		.,	Materials	Styles	Plan (Type)/ Orig. Use	Survey Year RLS/ILS/Gen	Comments/ NR Status
	Ht	N/C	В	uilt					
85 N 200 WEST	В	0/1 4	c.	1940	CONCRETE BLOCK	OTHER/UNCLEAR STYLE	OTHER/UNDEFINED AGRIC. PROCESSING	04	SMITH'S FEED MILL
90 N 200 WEST	D	0/0 1	c.	1965	REGULAR BRICK	RANCH/RAMBLER (GEN.)	BOXCAR APT. MULTIPLE DWELLING	04	6 UNITS; ADDRESS: 90-96 N
125 N 200 WEST	D	2/0 2	c.	1975	CONCRETE BLOCK	OTHER/UNCLEAR STYLE	SERVICE BAY/BUSINESS BUSINESS/OFFICE	04	RADIATOR KING
140 N 200 WEST	D	0/0	C.	1970	REGULAR BRICK	LATE 20TH CENT:OTHER	DOUBLE HOUSE /		ADDRESS: 140-142 N; NEWER
140 11 200 11251	_	0,0	•	23,0					CARPORT IN FRONT
		1					MULTIPLE DWELLING		
181 N 200 WEST	D	0/0 1	c.	1980	CONCRETE: OTHER	NEO-SPANISH/MEDITERR.	ANEAN COMM BUSINESS/OFFICE	MERCIAL COU	JRT 04 THE COURTYARD
200 N 200 WEST	D	0/0	c	1970	REGULAR BRICK	MODERN: OTHER	CHURCH/MEETINGHOUS	E 04	
200 IV 200 WEST		0/0	٠.	1570	STONE VENEER				
BOUNTIFUL 26TH & 58TH LDS		2							
? 295 N 200 WEST CARTER, DANIEL, BARN	A	0/0 2	c.	1850	STONE:OTHER/UNDEF.	OTHER/UNCLEAR STYLE	BARN-OTHER ANIMAL FACILITY	04 91	MAJOR REHAB PLANNED 1996-97
299 N 200 WEST	D	0/0 2	c.	1997	ROCK-FACED CONC. BL	KLATE 20TH CENT:OTHER	COMM./INDUSTRIAL BUSINESS/OFFICE	04	
305 N 200 WEST	D	0/0	c.	1980	CONCRETE BLOCK STONE VENEER	OTHER/UNCLEAR STYLE	COMM./INDUSTRIAL	04	
		1			STORE VERLER		BUSINESS/OFFICE		
315 N 200 WEST	A	0/1	c.	1890	SHINGLE SIDING	QUEEN ANNE	CROSSWING	04	OLD BRICK GRANARY ATTACHED TO REAR?
					REGULAR BRICK	VICTORIAN ECLECTIC			
		1.5					SINGLE DWELLING		
365 N 200 WEST	D	0/0	c.	1980	STUCCO/PLASTER STONE VENEER	LATE 20TH CENT:OTHER	1-PART BLOCK	04	
		1			CACALLA TALIAMEN		BUSINESS/OFFICE		



371 N 200 West A



380 N 200 West D



383 N 200 West C



? 390 N 200 West D (creek)



415 N 200 West A



21 S 200 West D



43 S 200 West C



56 S 200 West D



62 S 200 West D



63 S 200 West C



68 S 200 West D



72 S 200 West D

Address/	Eval./	OutB	Y	r.(s)	Madadala	Styles	Plan (Type)/ Orig. Use	Survey Year RLS/ILS/Gen	Comments/ NR Status
Property Name	Ht	N/C	В	uilt	Materials	Styles	Ong. Use	KES/IES/GCE	· · · · · · · · · · · · · · · · · · ·
371 N 200 WEST	A	1/0	c.	1890	SHINGLE SIDING	QUEEN ANNE	CROSSWING	04	
		1.5			REGULAR BRICK	VICTORIAN ECLECTIC	SINGLE DWELLING		
380 N 200 WEST	D	0/0 2	c.	1985	REGULAR BRICK	MODERN: OTHER	COMM./INDUSTRIAL BUSINESS/OFFICE	04	PARKVIEW BUILDING
383 N 200 WEST	C	0/0 1	c.	1940	ALUM./VINYL SIDING	20TH CENTURY: OTHER	OTHER RESIDENTIAL SINGLE DWELLING	04	
? 390 N 200 WEST	D	0/0	c.	1970	CONCRETE: OTHER	NOT APPLICABLE	CANAL/DITCH IRRIGATION	04	CREEK CHANNEL
415 N 200 WEST	A	0/1	c.	1868	REGULAR BRICK	CLASSICAL: OTHER	CENTRAL PASSAGE	04	
WILLEY, JEREMIAH AND		1.5			COBBLESTONE	GREEK REVIVAL	RESIDENTIAL (GEN.)	93	
21 S 200 WEST	D	0/0 1	c.	1990	REGULAR BRICK	NEO-ECLECTIC: OTHER	1-PART BLOCK BUSINESS/OFFICE	04	
43 S 200 WEST	С	0/0 1	c.	1945	ALUM./VINYL SIDING	POST-WWII: OTHER	EARLY RANCH / SINGLE DWELLING	04	ENLARGED FOR A PRESCHOOL
56 S 200 WEST	D	0/0 1	c.	1965	ROCK-FACED BRICK	RANCH/RAMBLER (GEN.)	BOXCAR APT. MULTIPLE DWELLING	04	4 UNITS
62 S 200 WEST	D	0/0 1	c.	1965	ROCK-FACED BRICK	RANCH/RAMBLER (GEN.)	BOXCAR APT. MULTIPLE DWELLING	04	4 UNITS
63 S 200 WEST	С	0/0 1	c.	1950	ALUM./VINYL SIDING	MINIMAL TRADITIONAL	WWII-ERA COTTAGE SINGLE DWELLING	04	NEW SIDING
68 S 200 WEST	D	0/0 1	c.	1965	ROCK-FACED BRICK	RANCH/RAMBLER (GEN.)	BOXCAR APT. MULTIPLE DWELLING	04	4 UNITS
72 S 200 WEST	D	0/0 1	c.	1965	ROCK-FACED BRICK	RANCH/RAMBLER (GEN.)	BOXCAR APT. MULTIPLE DWELLING	04	4 UNITS



105 S 200 West D



120 S 200 West B



160 S 200 West D



170 S 200 West B



198 S 200 West B



? 210 S 200 West D (side)



253 S 200 West D



? 255 S 200 West B (rear)



300-310 S 200 West



320 S 200 West D



345 S 200 West C



360 S 200 West D

						Ciun Si	ate Historic Preservation	>,,,,,,,,,,,,,,,,,,,,,,,,,,,,,,,,,,,,,,		
Address/ Property Name	Eval./ Ht			Yr.( Buil		Materials	Styles	Plan (Type)/ Orig. Use	Survey Year RLS/ILS/Gen	
105 S 200 WEST	D	0/0 1		c. 1	.985	WOOD:OTHER/UNDEF	NEO-ECLECTIC: OTHER	SERVICE STATION SERVICE STATION	04	MAVERICK
120 S 200 WEST	В	0/0 1		c. 1	.935	CONCRETE BLOCK	OTHER/UNCLEAR STYLE	1-PART BLOCK BUSINESS/OFFICE	04	
160 S 200 WEST	D	0/0 1	ı	c. 1	970	CONCRETE BLOCK	OTHER/UNCLEAR STYLE	SERVICE BAY/BUSINESS BUSINESS/OFFICE	04	
170 S 200 WEST	В	0/0	•	c. 1		REGULAR BRICK	MODERN: OTHER	1-PART BLOCK	04	
		1				CONCRETE BLOCK		BUSINESS/OFFICE		
198 S 200 WEST	В	1/0 2	)	c. 1	1940	REGULAR BRICK	OTHER/UNCLEAR STYLE	COMM./INDUSTRIAL WAREHOUSE	04	
? 210 S 200 WEST	D	0/0	)	c. 1	1995	CONCRETE BLOCK	NOT APPLICABLE	OTHER/UNDEFINED GOVERNMENT	04	SUBSTATION
253 S 200 WEST BOUNTIFUL POWER PLA	D	0/0 2	)	c. 1	1980	REGULAR BRICK	MODERN: OTHER	OTHER/UNDEFINED GOVERNMENT	04	
? 255 S 200 WEST	В	0/2	!	c. 1	1930	REGULAR BRICK	OTHER/UNCLEAR STYLE	OTHER/UNDEFINED	04	ATTACHED TO NEWER BUILDING AT 253 S 200 WEST
BOUNTIFUL POWER PLA	ANT	1						GOVERNMENT		
300 S 200 WEST	D	0/0 1	)	c. 1	1995	STUCCO/PLASTER	OTHER/UNCLEAR STYLE	COMMERCIAL COURT BUSINESS/OFFICE	04	BUSINESS CENTER
320 S 200 WEST	D	0/0	)	c. 1	1970	REGULAR BRICK	MODERN: OTHER	SERVICE BAY/BUSINESS	04	
		1				WOOD:OTHER/UNDEF		BUSINESS/OFFICE		
345 S 200 WEST	С	0/0	)	c. 1	1940	REGULAR BRICK	OTHER/UNCLEAR STYLE	SERVICE BAY/BUSINESS	04	NEWER FAÇADE
		1				CONCRETE BLOCK		BUSINESS/OFFICE		
360 S 200 WEST	D	1/0 1	)	c. 1	1970	ROCK-FACED BRICK	MODERN: OTHER	1-PART BLOCK BUSINESS/OFFICE	04	

<sup>?=</sup>approximate addressEvaluation Codes: A=eligible/architecturally significant B=eligible C=ineligible/altered D=ineligible/out of period U=undetermined/lack of info X=demolished



? 362 S 200 West D (rear)



375 S 200 West D



390 S 200 West D



415 S 200 West C



420 S 200 West B



440 S 200 West B



? 444 S 200 West B (rear)



460 S 200 West



465 S 200 West D



510 S 200 West D



408 N 275 East D

Address/ Property Nam	e	Eval./ Ht		Yr.(s) Built	Materials	Styles	Plan (Type)/ Orig. Use	Survey Year RLS/ILS/Ger	r Comments/ n NR Status
? 362 S	200 WEST	D	0/0 1	c. 1970	CORRUGATED METAL	OTHER/UNCLEAR STYLE	SERVICE BAY/BUSINESS WAREHOUSE	S 04	BEHIND 360 S
375 S	200 WEST	D	0/0 1	c. 1975	ALUM./VINYL SIDING	OTHER/UNCLEAR STYLE	OTHER BUSINESS/OFFICE	04	
390 S	200 WEST	D	0/0 1	c. 1970	CORRUGATED METAL	OTHER/UNCLEAR STYLE	SERVICE BAY/BUSINESS BUSINESS/OFFICE	S 04	
415 S	200 WEST	C	0/0	c. 1950	CONCRETE BLOCK	OTHER/UNCLEAR STYLE	1-PART BLOCK	04	SIDE ADDITION
			1		ALUM./VINYL SIDING		BUSINESS/OFFICE		
420 S	200 WEST	В	0/0	c. 1940	REGULAR BRICK	OTHER/UNCLEAR STYLE	SERVICE BAY/BUSINESS	S 04	
			1		CONCRETE BLOCK		BUSINESS/OFFICE		
440 S	200 WEST	В	0/1	c. 1915	REGULAR BRICK STUCCO/PLASTER	BUNGALOW	BUNGALOW	04	
			1		STOCCO/I EASTER		SINGLE DWELLING		
? 444 S	200 WEST	В	0/0 1	c. 1950	) CONCRETE BLOCK	POST-WWII: OTHER	OTHER RESIDENTIAL SINGLE DWELLING	04	RESIDENCE BEHIND 440 S
460 S	200 WEST	C	0/0	c. 1920	) WOOD:OTHER/UNDEF	OTHER/UNCLEAR STYLE	04 OLD HOUS	SE BURIED IN	REAR OF BUILDING
			1	c. 1980			SINGLE DWELLING		
465 S	200 WEST	D	0/0 1.5	c. 198	REGULAR BRICK	MODERN: OTHER	OTHER BUSINESS/OFFICE	04	
510 S	200 WEST	D	0/0	c. 199	REGULAR BRICK CONCRETE: OTHER	MODERN: OTHER	OTHER	04	
BANK ONE			1		CO. IOIGIE.		FINANCIAL INST.		
408 N	275 EAST	D	0/0 1	c. 196	5 REGULAR BRICK	RANCH/RAMBLER (GEN.)	RANCH / RAMBLER SINGLE DWELLING	04	

**300 EAST** 



47 N 300 East A



48 N 300 East B



57 N 300 East A



60 N 300 East C



83-85 N 300 East D



90 N 300 East B



105 N 300 East A



? 110 N 300 East D



135 N 300 East B



144 N 300 East B



162 N 300 East

Address/ Property Name	Eval./ Ht	OutB N/C	Yr.(s) Built	Materials	Styles	Plan (Type)/ Orig. Use	Survey Year RLS/ILS/Gen	
47 N 300 EAST	A	0/0 1	c. 1950	) STRIATED BRICK	EARLY RANCH (GEN.)	EARLY RANCH / SINGLE DWELLING	04	
48 N 300 EAST	В	0/0	c. 194	ASBESTOS SIDING	EARLY RANCH (GEN.)	WWII-ERA COTTAGE	04	
		1				SINGLE DWELLING		
57 N 300 EAST SHILL, HYRUM AND SARAH,		1/0 1.5	c. 188	5 REGULAR BRICK	VICTORIAN ECLECTIC	CENTRAL PASSAGE SINGLE DWELLING	04 93	
60 N 300 EAST	С	0/0	c. 192	ALUM./VINYL SIDING	BUNGALOW NEO-VICTORIAN	BUNGALOW	04	BUNGALOW BURIED IN REAR?
83 N 300 EAST	D	1 0/0 1.5	c. 1995 c. 199	5 REGULAR BRICK ALUM./VINYL SIDING	LATE 20TH CENT:OTHER	SINGLE DWELLING DOUBLE HOUSE / MULTIPLE DWELLING	04	ADDRESS: 83-85 N
90 N 300 EAST	В	0/1	c. 195	REGULAR BRICK ASBESTOS SIDING	EARLY RANCH (GEN.)	OTHER LATE 20TH C.	04	
105 N 300 EAST	A	0/0 1	c. 194	) SHINGLE SIDING	MINIMAL TRADITIONAL	WWII-ERA COTTAGE SINGLE DWELLING	04	
? 110 N 300 EAST	D	0/0	c. 196	5 REGULAR BRICK	SPLIT LEVEL (GEN.)	SPLIT LEVEL	04	
		1.5		ALUM./VINYL SIDING		SINGLE DWELLING		
135 N 300 EAST	В	1/0	c. 192	STRIATED BRICK	BUNGALOW	BUNGALOW	04	
144 N 300 EAST	В	1 1/0 1	c. 194	STONE VENEER  5 ALUM./VINYL SIDING	MINIMAL TRADITIONAL	SINGLE DWELLING WWII-ERA COTTAGE SINGLE DWELLING	04	
162 N 300 EAST	A	0/1 1	c. 194	5 SHIP-LAP SIDING	MINIMAL TRADITIONAL	WWII-ERA COTTAGE SINGLE DWELLING	04	



175 N 300 East B



198 N 300 East B



240 N 300 East B



245 N 300 East C



267 N 300 East



270-272 N 300 East B



290 N 300 East B



307 N 300 East A



322 N 300 East B



344 N 300 East A



349 N 300 East C



360 N 300 East D

Address/	Eval /	OutB	Yr.	(s)	Ciun Si	are Historic Preservation	Plan (Type)/	Survey Year	Comments/
Property Name					Materials	Styles	Orig. Use	RLS/ILS/Gen	
	Ht	N/C	Bui	ilt					
175 N 300 EAST	В	0/0 1	<b>c</b> . 1	1955	STRIATED BRICK	EARLY RANCH (GEN.)	EARLY RANCH WITH SINGLE DWELLING	04	
198 N 300 EAST	В	0/1 1	<b>c</b> . 1	1955	STRIATED BRICK	EARLY RANCH (GEN.)	EARLY RANCH / SINGLE DWELLING	04	
240 N 300 EAST	В	0/1 1	c. :	1950	ALUM./VINYL SIDING	EARLY RANCH (GEN.)	EARLY RANCH / SINGLE DWELLING	04	
245 N 300 EAST	С	0/1 1	c. :	1950	ALUM./VINYL SIDING	EARLY RANCH (GEN.)	EARLY RANCH / SINGLE DWELLING	04	NEW SIDING & WINDOW
267 N 300 EAST	С	0/0	c.	1905	WOOD:OTHER/UNDEF	LATE 20TH CENT:OTHER	CROSSWING		VICTORIAN ERA HOUSE INSIDE; MASSIVE SIDE ADDITION &
		1			STUCCO/PLASTER	VICTORIAN: OTHER	SINGLE DWELLING		GARAGE
270 N 300 EAST	В	0/0 1	c.	1965	REGULAR BRICK	RANCH/RAMBLER (GEN.)	DOUBLE HOUSE / MULTIPLE DWELLING	04	ADDRESS: 270-272 N
290 N 300 EAST	В	0/0 1	c.	1950	SHINGLE SIDING	EARLY RANCH (GEN.)	EARLY RANCH WITH SINGLE DWELLING	04	
307 N 300 EAST	A	0/1 1	c.	1940	REGULAR BRICK	MINIMAL TRADITIONAL	WWII-ERA COTTAGE SINGLE DWELLING	04	
322 N 300 EAST	В	0/0 1	c.	1955	STRIATED BRICK	EARLY RANCH (GEN.)	EARLY RANCH / SINGLE DWELLING	04	
344 N 300 EAST	Α	0/0	c.	1950	STRIATED BRICK	EARLY RANCH (GEN.)	EARLY RANCH WITH	04	
		1					SINGLE DWELLING		
349 N 300 EAST	С	0/1	c.	1910	REGULAR BRICK ALUM./VINYL SIDING	BUNGALOW	BUNGALOW	04	LARGE SIDE ADDITION
		1					SINGLE DWELLING		
360 N 300 EAST	D	0/0 1.5	c.	1965	REGULAR BRICK	SPLIT LEVEL (GEN.)	SPLIT LEVEL WITH SINGLE DWELLING	04	

<sup>?=</sup>approximate addressEvaluation Codes: A=eligible/architecturally significant B=eligible C=ineligible/altered D=ineligible/out of period U=undetermined/lack of info X=demolished



373 N 300 East D



396 N 300 East A



397 N 300 East B



37 S 300 East D



38 S 300 East C



71 S 300 East D



80 S 300 East B



95 S 300 East B



96 S 300 East B



96 S 300 East (outbuildings)



? 135 S 300 East B



150 S 300 East D

Address/ Property Name	Eval./ Ht	OutB N/C		r.(s) Materials Built		Styles	Plan (Type)/ Orig. Use	Survey Year RLS/ILS/Gen	
373 N 300 EAST	D	1/0 1	c.	1960 REGULAR BRICK		RANCH/RAMBLER (GEN.)	RANCH / RAMBLER SINGLE DWELLING	04	
396 N 300 EAST	A	1/0	c.	1920 REGULAR BRICK		BUNGALOW PRAIRIE SCHOOL	BUNGALOW SINGLE DWELLING	04	
397 N 300 EAST	В	0/1	c.	1895 REGULAR BRICK		VICTORIAN ECLECTIC VICTORIAN GOTHIC	OTHER RESIDENTIAL		LARGE NEW ADDITION, BUT ORIGINAL HOME STILL INTACT; ADOBE HOUSE IN REAR?
		1.5					SINGLE DWELLING		
37 S 300 EAST	D	0/0 1	c.	1970 REGULAR BRICK		MODERN: OTHER	OTHER LATE 20TH C. SINGLE DWELLING	04	
38 S 300 EAST	С	1/0	c.	1930 ALUM./VINYL SID	DING	PERIOD REVIVAL: OTHER COLONIAL REVIVAL		04	
		1					SINGLE DWELLING		
71 S 300 EAST	D	0/0 1	c.	1970 REGULAR BRICK		LATE 20TH CENT:OTHER	OTHER LATE 20TH C. SINGLE DWELLING	04	
80 S 300 EAST	В	0/1 1	c.	1950 SHINGLE SIDING		MINIMAL TRADITIONAL	WWII-ERA COTTAGE SINGLE DWELLING	04	
95 S 300 EAST	В	1/0 1	c.	1915 REGULAR BRICK	-	BUNGALOW	BUNGALOW SINGLE DWELLING	04	NEWER PORCH COLS
96 S 300 EAST	В	0/1	c.	1910 ASBESTOS SIDINO	G	20TH CENTURY: OTHER	OTHER RESIDENTIAL	04	OLDER HOME IN REAR?
		1				VICTORIAN: OTHER	SINGLE DWELLING		
? 135 S 300 EAST	В	0/1 1	c.	1955 REGULAR BRICK		RANCH/RAMBLER (GEN.)	RANCH / RAMBLER SINGLE DWELLING	04	
150 S 300 EAST	D	0/0	c.	1975 STUCCO/PLASTER		NEO-TUDOR/ENGLISH	OTHER LATE 20TH C.	04	
		2		REGULAR BRICK			SINGLE DWELLING		



195 S 300 East B



208 S 300 East B



215 S 300 East D



215 S 300 East (alternate view)



245 S 300 East C



250 S 300 East A



275 S 300 East C



280-284 S 300 East



290 S 300 East B



295 S 300 East A



310 S 300 East B



338 S 300 East B

Address/ Property Name		Eval./	OutB	Yr.(s)	Materials	Styles	Plan (Type)/ Orig. Use	Survey Year RLS/ILS/Gen	Comments/ NR Status	
Troperty Nan		Ht	N/C	N/C Built				<b>3</b>		
195 S	300 EAST	В	0/1 1	c.	1950	REGULAR BRICK	MINIMAL TRADITIONAL	WWII-ERA COTTAGE SINGLE DWELLING	04	
208 S	300 EAST	В	0/	c.	1945	COBBLESTONE	ENGLISH COTTAGE	PERIOD COTTAGE		MATCHING ADDITIONS; STONE PROBABLY NOT ORIGINAL
			1.5					SINGLE DWELLING		
215 S	300 EAST	D	0/0	c.	1965	ROCK-FACED BRICK STONE VENEER	MODERN: OTHER	OTHER	04	NOW DAYCARE
			1			STONE VENDER		BUSINESS/OFFICE		
245 S	300 EAST	С	0/0	c.	1945	ALUM./VINYL SIDING	EARLY RANCH (GEN.)	EARLY RANCH WITH	04	NEW VENEERS
			1			STONE VENEER		SINGLE DWELLING		
250 S	300 EAST	A	0/1	c.	1873	STUCCO/PLASTER ADOBE BRICK	CLASSICAL: OTHER	HALL-PARLOR	04	
WILLIAM AN	ND MARIA GARRET	Γ	1			ADODE BRICK		SINGLE DWELLING	93	
275 S	300 EAST	С	0/1 1	c.	1955	ALUM./VINYL SIDING	RANCH/RAMBLER (GEN.)	RANCH / RAMBLER SINGLE DWELLING	04	
280 S	300 EAST	D	0/0 1	c.	1990	ALUM./VINYL SIDING	LATE 20TH CENT:OTHER	ROW HOUSE MULTIPLE DWELLING	04	TRIPLEX
290 S	300 EAST	В	0/	c.	1895	REGULAR BRICK	VICTORIAN ECLECTIC	OTHER RESIDENTIAL	04	SIDE ADDITION
			1.5			STUCCO/PLASTER		SINGLE DWELLING		
295 S	300 EAST	<b>A</b>	0/1 1	c.	1950	STRIATED BRICK	EARLY RANCH (GEN.)	EARLY RANCH / SINGLE DWELLING	04	
310 S	300 EAST	В	0/1 1	c.	1950	REGULAR BRICK	EARLY RANCH (GEN.)	EARLY RANCH WITH SINGLE DWELLING	04	
338 S	300 EAST	В	1/0 1	c.	1920	STUCCO/PLASTER	BUNGALOW	BUNGALOW SINGLE DWELLING	04	



360 S 300 East C



450 S 300 East A



480-486 S 300 East D



487 S 300 East Δ





73-75 E 300 North D



85 E 300 North B



132 E 300 North C



131-141 E 300 North D



146 E 300 North B



155 E 300 North A



167-169 E 300 North D

(printout date:2004)

						Clun Su	ne misioric i reservation c	jjice		
Address/ Property Name		Eval./	OutB	Yr.	s) Materials		Styles	Plan (Type)/ Orig. Use	Survey Year RLS/ILS/Gen	
Troperty Mani	•	Ht	N/C	Bui			•	C		
360 S	300 EAST	С	1/0 1	c. 1	920 ALUM./VINYL	SIDING	BUNGALOW	BUNGALOW SINGLE DWELLING	04	
450 S	300 EAST	A	0/1	c. 1	890 STUCCO/PLAS STRIATED BR		VICTORIAN ECLECTIC	CROSSWING	04	REMODELED ENTRY
			1	c. 19	950			SINGLE DWELLING		
480 S	300 EAST	D	0/0	c. 2	000 REGULAR BR		LATE 20TH CENT:OTHER	ROW HOUSE	04	ADDRESS: 480-486 S; 4 UNITS
			1			LOM, THE DIDING		MULTIPLE DWELLING		
487 S	300 EAST	Α	0/1	c. 1	910 STUCCO/PLAS	STER	VICTORIAN: OTHER COLONIAL REVIVAL	CROSSWING	04	
			1				COLONIAL REVIVAL	SINGLE DWELLING		
73 E	300 NORTH	D	0/0 1	<b>c</b> . 1	980 REGULAR BR	ICK	LATE 20TH CENT:OTHER	DOUBLE HOUSE / MULTIPLE DWELLING	04	ADDRESS: 73-75 E
85 E	300 NORTH	В	0/0 1	<b>c</b> . 1	945 REGULAR BR	ICK	MINIMAL TRADITIONAL	WWII-ERA COTTAGE SINGLE DWELLING	04	
132 E	300 NORTH	С	0/0	<b>c</b> . 1	.950 ALUM./VINYI	SIDING	MINIMAL TRADITIONAL	WWII-ERA COTTAGE	04	
			1					SINGLE DWELLING		
133 E	300 NORTH	D	1/0 1	<b>c.</b> 1	975 STRIATED BR	ICK	POST-WWII: OTHER	OTHER APT./HOTEL MULTIPLE DWELLING	04	ADDRESS: 133-141 E
146 E	300 NORTH	В	0/0 1	<b>c.</b> 1	945 SHINGLE SID	ING	20TH CENTURY: OTHER	OTHER RESIDENTIAL SINGLE DWELLING	04	
			1							
155 E	300 NORTH	A	2/0 1	c. :	915 ROCK-FACED	CONC. B	LKBUNGALOW	BUNGALOW SINGLE DWELLING	04	
167 E	300 NORTH	D	0/0 1	c. :	1975 REGULAR BR	ICK	MANSARD	DOUBLE HOUSE / MULTIPLE DWELLING	04	ADDRESS: 167-169 E

<sup>?=</sup>approximate addressEvaluation Codes: A=eligible/architecturally significant B=eligible C=ineligible/altered D=ineligible/out of period U=undetermined/lack of info X=demolished



170 E 300 North B



220 E 300 North D



235 E 300 North D



237 E 300 North



240 E 300 North D



253-257 E 300 North D



260 E 300 North A



277 E 300 North D



280 E 300 North B



290 E 300 North D



334 E 300 North B



350 E 300 North

Address/ Property Name	Eval./ O	outB N/C	Yr.( Bui	Materials	Styles	Plan (Type)/ Orig. Use	Survey Year RLS/ILS/Gen	Comments/ NR Status
170 E 300 NORTH	B 0		c. 1	955 STRIATED BRICK	RANCH/RAMBLER (GEN.)	RANCH / RAMBLER SINGLE DWELLING	04	
220 E 300 NORTH	D 0		c. 2	000 STUCCO/PLASTER REGULAR BRICK	NEO-ECLECTIC: OTHER	OTHER LATE 20TH C. SINGLE DWELLING	04	
235 E 300 NORTH	D 1		c. 1	965 STRIATED BRICK	POST-WWII: OTHER	OTHER APT./HOTEL MULTIPLE DWELLING	04	4 UNITS
237 E 300 NORTH	D 1		c. 1	965 STRIATED BRICK	POST-WWII: OTHER	OTHER APT./HOTEL MULTIPLE DWELLING	04	4 UNITS
240 E 300 NORTH	D 1	1/0 I	c. 1	965 REGULAR BRICK	POST-WWII: OTHER	OTHER LATE 20TH C. SINGLE DWELLING	04	
253 E 300 NORTH	D 2		c. 1	970 REGULAR BRICK	POST-WWII: OTHER	OTHER APT./HOTEL MULTIPLE DWELLING	04	4 UNITS; ADDRESS: 253-257 E
260 E 300 NORTH	A (	0/1 I	c. 1	950 STRIATED BRICK	EARLY RANCH (GEN.)	EARLY RANCH / SINGLE DWELLING	04	
277 E 300 NORTH	D 2	2/0 I	c. 1	970 REGULAR BRICK	POST-WWII: OTHER	RANCH / RAMBLER SINGLE DWELLING	04	
280 E 300 NORTH	B (	0/1 I	c. 1	940 CLAPBOARD SIDING	MINIMAL TRADITIONAL	WWII-ERA COTTAGE SINGLE DWELLING	04	
290 E 300 NORTH	D (	0/0	c. 1	980 REGULAR BRICK ALUM./VINYL SIDING	LATE 20TH CENT:OTHER	OTHER LATE 20TH C.	04	
	1	l				SINGLE DWELLING		
334 E 300 NORTH	B (	0/1 1	c. 1	950 ALUM./VINYL SIDING	G EARLY RANCH (GEN.)	EARLY RANCH / SINGLE DWELLING	04	
350 E 300 NORTH	B (	0/1 l	c. 1	950 REGULAR BRICK	MINIMAL TRADITIONAL	WWII-ERA COTTAGE SINGLE DWELLING	04	



355 E 300 North C



362 E 300 North D



363 E 300 North B



363 E 300 North (garage)



49 W 300 North A



94 W 300 North C



95-99 W 300 North D



108 W 300 North



116 W 300 North D



125 W 300 North C



? 130 W 300 North B



133 W 300 North D

Address/ Property Name		Eval./	OutB N/C		r.(s) uilt	Materials	Styles	Plan (Type)/ Orig. Use	Survey Year RLS/ILS/Gen	Comments/ NR Status
355 E 30	00 NORTH	С	0/0 1	c.	1955	ALUM./VINYL SIDING	EARLY RANCH (GEN.)	EARLY RANCH / SINGLE DWELLING	04	
362 E 30	00 NORTH	D	0/0 1	c.	1965	ROMAN BRICK	POST-WWII: OTHER	OTHER LATE 20TH C. SINGLE DWELLING	04	
363 E 30	00 NORTH	В	0/1 1	c.	1945	SHINGLE SIDING	MINIMAL TRADITIONAL	WWII-ERA COTTAGE SINGLE DWELLING	04	
49 W 30	00 NORTH	A	0/1 1.5	c.	1935	REGULAR BRICK	MINIMAL TRADITIONAL	CAPE COD SINGLE DWELLING	04	
94 W 30	00 NORTH	С	1/1 1	c.	1920	STUCCO/PLASTER	BUNGALOW	BUNGALOW SINGLE DWELLING	04	REMODELED BUNGALOW?
95 W 30	00 NORTH	D	0/0 1	c.	2000	REGULAR BRICK	LATE 20TH CENT:OTHER	DOUBLE HOUSE / MULTIPLE DWELLING	04	ADDRESS: 95-99 W
108 W 30	00 NORTH	A	0/1 1	c.	1940	SHINGLE SIDING	ENGLISH COTTAGE	PERIOD COTTAGE SINGLE DWELLING	04	
116 W 30	00 NORTH	D	0/0 1.5	c.	1975	SHINGLE SIDING	MANSARD	OTHER LATE 20TH C. SINGLE DWELLING	04	
125 W 30	00 NORTH	С	0/1 1	c.	1950	ALUM./VINYL SIDING	MINIMAL TRADITIONAL	WWII-ERA COTTAGE SINGLE DWELLING	04	NEWER WINDOWS
? 130 W 30	00 NORTH	В	0/1 1	c.	1950	REGULAR BRICK	EARLY RANCH (GEN.)	EARLY RANCH / SINGLE DWELLING		ACROSS BRIDGE IN REAR OF PROPERTY; GARAGE AT STREET
133 W 36	00 NORTH	В	0/0	c.	1930	ASBESTOS SIDING	20TH CENTURY: OTHER	OTHER RESIDENTIAL SINGLE DWELLING		REAR & SIDE OF 135 W; CONVERTED GARAGE?



135 W 300 North D



140 W 300 North D



155 W 300 North C



160 W 300 North C



166 W 300 North B



? 170 W 300 North D



173 W 300 North A



175 W 300 North B



179 W 300 North A



186 W 300 North C



28-42 E 300 South D

Address/ Property Name	Eval./	OutB	Yr.(s)	Materials	Styles	Plan (Type)/ Orig. Use	Survey Year RLS/ILS/Gen	
	Ht	N/C	Built			•		
135 W 300 NORTH	D	0/0 1	c. 1946	ASBESTOS SIDING	MINIMAL TRADITIONAL	WWII-ERA COTTAGE SINGLE DWELLING	04	
140 W 300 NORTH	D	0/0 1	c. 1990	STUCCO/PLASTER	NEO-SPANISH/MEDITERR.	ANEAN RANC SINGLE DWELLING	CH WITH GARA	GE 04
155 W 300 NORTH	С	0/1 1	c. 1945	ALUM./VINYL SIDING	MINIMAL TRADITIONAL	WWII-ERA COTTAGE SINGLE DWELLING	04	NEWER SIDING & WINDOWS
160 W 300 NORTH	C	1/0 1	c. 1945	ALUM./VINYL SIDING	MINIMAL TRADITIONAL	WWII-ERA COTTAGE SINGLE DWELLING	04	
166 W 300 NORTH	В	0/1 1	c. 1945	REGULAR BRICK	MINIMAL TRADITIONAL	WWII-ERA COTTAGE SINGLE DWELLING	04	
? 170 W 300 NORTH	D	0/0	2004	ALUM./VINYL SIDING	LATE 20TH CENT:OTHER	ROW HOUSE	04	CONSTRUCTION IN PROGRESS
		2		REGULAR BRICK		MULTIPLE DWELLING		
173 W 300 NORTH	A	0/1	c. 1940	REGULAR BRICK	ENGLISH COTTAGE	PERIOD COTTAGE	04	
		1				SINGLE DWELLING		
175 W 300 NORTH	В	0/1 1	c. 1950	REGULAR BRICK	MINIMAL TRADITIONAL	WWII-ERA COTTAGE SINGLE DWELLING	04	
179 W 300 NORTH	A	0/1 1	c. 1910	REGULAR BRICK	BUNGALOW	BUNGALOW SINGLE DWELLING	04	
186 W 300 NORTH	С	0/1 1	c. 1945	ALUM./VINYL SIDING	MINIMAL TRADITIONAL	WWII-ERA COTTAGE SINGLE DWELLING	04	NEW SIDING
28 E 300 SOUTH	D	0/0	c. 2000	ALUM./VINYL SIDING STUCCO/PLASTER	LATE 20TH CENT:OTHER	ROW HOUSE	04	TRIPLEX ADDRESS: 28-42 E
		2		REGULAR BRICK		MULTIPLE DWELLING		

<sup>?=</sup>approximate addressEvaluation Codes: A=eligible/architecturally significant B=eligible C=ineligible/altered D=ineligible/out of period U=undetermined/lack of info X=demolished



46 E 300 South B



? 55 E 300 South A



60 E 300 South A



72-74 E 300 South D



106 E 300 South A



127 E 300 South B



138 E 300 South B



147 E 300 South



150 E 300 South A



159 E 300 South D



160 E 300 South B



163 E 300 South D

Address/ Property Name	Eval./ OutB	.,	Materials	Styles	Plan (Type)/ Orig. Use	Survey Year RLS/ILS/Gen	Comments/ NR Status
46 E 300 SOUTH	B 0/1	c. 1950	) REGULAR BRICK	MINIMAL TRADITIONAL	WWII-ERA COTTAGE SINGLE DWELLING	04	
? 55 E 300 SOUTH	A 0/0 1	c. 1950	) REGULAR BRICK	MODERN: OTHER	ENFRAMED BLOCK BUSINESS/OFFICE	04	
60 E 300 SOUTH	A 0/1	c. 1950	) REGULAR BRICK	EARLY RANCH (GEN.)	EARLY RANCH / SINGLE DWELLING	04	
72 E 300 SOUTH	D 1/0	c. 1965	5 ROCK-FACED BRICK	POST-WWII: OTHER	DOUBLE HOUSE / MULTIPLE DWELLING	04	ADDRESS: 72-74 E
106 E 300 SOUTH	A 1/0	c. 1920	) REGULAR BRICK	BUNGALOW PRAIRIE SCHOOL	BUNGALOW SINGLE DWELLING	04	
127 E 300 SOUTH	B 0/1	c. 1955	5 STRIATED BRICK	EARLY RANCH (GEN.)	EARLY RANCH / SINGLE DWELLING	04	
138 E 300 SOUTH	B 0/1 1	c. 1920	) REGULAR BRICK	BUNGALOW	BUNGALOW SINGLE DWELLING	04	HISTORIC PORCH ENCLOSURE
147 E 300 SOUTH	A 0/0 1	c. 195	5 STRIATED BRICK	RANCH/RAMBLER (GEN.)	RANCH WITH GARAGE SINGLE DWELLING	04	
150 E 300 SOUTH	A 0/1	c. 1910	0 REGULAR BRICK STUCCO/PLASTER	BUNGALOW	BUNGALOW SINGLE DWELLING	04	
159 E 300 SOUTH	D 2/0 1.5	c. 197	0 STRIATED BRICK	POST-WWII: OTHER	BOXCAR APT. MULTIPLE DWELLING	04	4 UNITS
160 E 300 SOUTH	B 1/0	c. 195	5 WOOD:OTHER/UNDEF	RANCH/RAMBLER (GEN.)	RANCH / RAMBLER SINGLE DWELLING	04	
163 E 300 SOUTH	D 1/0 1.5	c. 197	0 STRIATED BRICK	POST-WWII: OTHER	BOXCAR APT. MULTIPLE DWELLING	04	4 UNITS



170 E 300 South B



190-196 E 300 South D



195 E 300 South C



223 E 300 South B



234 E 300 South D



240 E 300 South A



245 E 300 South B



255 E 300 South B



265 E 300 South C



266 E 300 South A



275 E 300 South B



284-286 E 300 South B

(printout date:2004)

### Architectural Survey Data for BOUNTIFUL Utah State Historic Preservation Office

Address/ Property Name	Eval./ Ht	OutB N/C	Yr.(s) Built	Materials	Styles	Plan (Type)/ Orig. Use	Survey Year RLS/ILS/Gen	
170 E 300 SOUTH	В	0/1 1	c. 195	O ALUM./VINYL SIDING	EARLY RANCH (GEN.)	EARLY RANCH / SINGLE DWELLING	04	
190 E 300 SOUTH	D	1/0 1.5	c. 198	0 REGULAR BRICK	LATE 20TH CENT:OTHER	OTHER APT./HOTEL MULTIPLE DWELLING	04	ADDRESS: 190-196 E
195 E 300 SOUTH	С	1/0	c. 190	5 REGULAR BRICK	BUNGALOW LATE 20TH CENT:OTHER	BUNGALOW	04	SECOND STORY ADDITION
		2			LATE 20TH CENT.OTHER	SINGLE DWELLING		
223 E 300 SOUTH	В	1/0	c. 195	9 ALUM./VINYL SIDING	EARLY RANCH (GEN.)	EARLY RANCH /	04	
		1		STRIATED BRICK		SINGLE DWELLING		
234 E 300 SOUTH	D	0/0	c. 200	3 ALUM./VINYL SIDING	LATE 20TH CENT:OTHER	RANCH WITH GARAGE	04	
		1		REGULAR BRICK		SINGLE DWELLING		
240 E 300 SOUTH	A	1/0	c. 195	5 REGULAR BRICK	RANCH/RAMBLER (GEN.)	RANCH / RAMBLER	04	
		1		MULTI-COLOR BRICK		SINGLE DWELLING		
245 E 300 SOUTH	В	0/0 1	c. 194	5 SHINGLE SIDING	MINIMAL TRADITIONAL	WWII-ERA COTTAGE SINGLE DWELLING	04	NEW STOOP ENCLOSURE
255 E 300 SOUTH	В	0/0 1	c. 194	5 SHINGLE SIDING	MINIMAL TRADITIONAL	WWII-ERA COTTAGE SINGLE DWELLING	04	
265 E 300 SOUTH	C	0/0	c. 194	5 ALUM./VINYL SIDING	MINIMAL TRADITIONAL	WWII-ERA COTTAGE		GARAGE COVERSION IN PROGRESS 2004
		1				SINGLE DWELLING		
266 E 300 SOUTH	A	0/1 1	c. 194	5 STRIATED BRICK	MINIMAL TRADITIONAL	WWII-ERA COTTAGE SINGLE DWELLING	04	
275 E 300 SOUTH	В	0/0 1	c. 194	5 SHINGLE SIDING	MINIMAL TRADITIONAL	WWII-ERA COTTAGE SINGLE DWELLING	04	
284 E 300 SOUTH	В	0/1	c. 191	5 ALUM./VINYL SIDING	BUNGALOW	DOUBLE HOUSE /	04	NEW SIDING; ADDRESS: 284-286 E
		1			COLONIAL REVIVAL	MULTIPLE DWELLING		



285 E 300 South B



351 E 300 South C



361 E 300 South B



40 W 300 South B



45 W 300 South A



85 W 300 South D



118-124 W 300 South D



127 W 300 South B



? 138 W 300 South D



139 W 300 South C



140 W 300 South D



146 W 300 South D

Address/	Eval./	OutB	Y	r.(s)	Ciun Si	ute Historic Preservation	Plan (Type)/	Survey Year	Comments/
Property Name				` ,	Materials	Styles	Orig. Use	RLS/ILS/Gen	NR Status
	Ht	N/C	В	Built					
285 E 300 SOUTH	В	0/0 1	c.	1945	SHIP-LAP SIDING	MINIMAL TRADITIONAL	WWII-ERA COTTAGE SINGLE DWELLING	04	
351 E 300 SOUTH	С	1/0 1	c.	1950	ALUM./VINYL SIDING	EARLY RANCH (GEN.)	EARLY RANCH / SINGLE DWELLING	04	
361 E 300 SOUTH	В	0/1 1	c.	1945	SHINGLE SIDING	MINIMAL TRADITIONAL	WWII-ERA COTTAGE SINGLE DWELLING	04	
40 W 300 SOUTH	В	0/0	c.	1925	ASBESTOS SIDING	BUNGALOW	BUNGALOW	04	
		1					SINGLE DWELLING		
45 W 300 SOUTH AMERICAN LEGION	A	0/0 1		1938	REGULAR BRICK	COLONIAL REVIVAL	OTHER MEETING HALL	04	
85 W 300 SOUTH	D	0/0	c.	1965	CONCRETE FRAME STONE VENEER	OTHER/UNCLEAR STYLE	COMM./INDUSTRIAL	04	ARVIN'S FLOWERS
118 W 300 SOUTH	D	2 0/0 2	c.	1999	STUCCO/PLASTER	LATE 20TH CENT:OTHER	BUSINESS/OFFICE OTHER APT./HOTEL MULTIPLE DWELLING	04	4 UNITS; ADDRESS: 118-124 W
127 W 300 SOUTH	В	0/1	c.	1959	ALUM./VINYL SIDING	RANCH/RAMBLER (GEN.)	RANCH / RAMBLER	04	
? 138 W 300 SOUTH	D	1 0/0 1	c.	1995	OVERSIZED BRICK	OTHER/UNCLEAR STYLE	SINGLE DWELLING OTHER COMMERCIAL (GEN.)	04	STORAGE UNITES BEHIND 140 W
139 W 300 SOUTH	С	0/1	c.	1890	REGULAR BRICK	VICTORIAN: OTHER LATE 20TH CENT:OTHER	HALL-PARLOR	04	NEWER SECOND STORY
		2					SINGLE DWELLING		
140 W 300 SOUTH	D	0/0 1	c.	1990	STUCCO/PLASTER	OTHER/UNCLEAR STYLE	OTHER BUSINESS/OFFICE	04	
146 W 300 SOUTH	D	0/0 1.5	c.	1985	REGULAR BRICK	LATE 20TH CENT:OTHER	COMM./INDUSTRIAL BUSINESS/OFFICE	04	

<sup>?=</sup>approximate addressEvaluation Codes: A=eligible/architecturally significant B=eligible C=ineligible/altered D=ineligible/out of period U=undetermined/lack of info X=demolished



147 W 300 South A



155 W 300 South D



166 W 300 South C



175-177 W 300 South D





49-55 N 400 East B



95 N 400 East A



100 N 400 East A



100 N 400 East (rear)



109-117 N 400 East



145 N 400 East B



200 N 400 East B

				Oun Su	tie Mistoric 1 reservation o	yjiee		
Address/ Property Name	Eval./	OutB	Yr.(s)	Materials	Styles	Plan (Type)/ Orig. Use	Survey Year RLS/ILS/Gen	
Troporty Times	Ht	N/C	Built		•			
147 W 300 SOUTH	Α	0/1	c. 1910	SHINGLE SIDING REGULAR BRICK	BUNGALOW	BUNGALOW	04	TRANSITIONAL BUNGALOW
		1.5		REGULAR BRICK		SINGLE DWELLING		
155 W 300 SOUTH	D	0/0 1	c. 1975	REGULAR BRICK	OTHER/UNCLEAR STYLE	OTHER COMMERCIAL (GEN.)	04	DOUBLE D STORAGE UNITS
166 W 300 SOUTH	С	0/0	c. 1945	STUCCO/PLASTER	EARLY RANCH (GEN.)	EARLY RANCH /		NEWER CARPORT & OTHER CHANGES
		1				SINGLE DWELLING		
172 W 300 SOUTH	X	0/1	c. 1875	STUCCO/PLASTER	VERNACULAR GREEK REVIVAL	OTHER/UNDEFINED	04	COM
		1.5				RESIDENTIAL (GEN.)		
175 W 300 SOUTH	D	0/0	c. 1970	STUCCO/PLASTER REGULAR BRICK	OTHER/UNCLEAR STYLE	COMMERCIAL COURT	04	ADDRESS: 175-177
		1		ADODA IN DATE OF		BUSINESS/OFFICE		
49 N 400 EAST	В	1/0 1	c. 1959	STRIATED BRICK	RANCH/RAMBLER (GEN.)	DOUBLE HOUSE / MULTIPLE DWELLING	04	ADDRESS: 49-55 N
95 N 400 EAST	A	1/0	c. 1925	STRIATED BRICK	BUNGALOW	BUNGALOW	04	
		1				SINGLE DWELLING		
100 N 400 EAST BOUNTIFUL COMMUNITY	Α	0/0 1	1954 1961	REGULAR BRICK	MODERN: OTHER	CHURCH/MEETINGHOUS RELIGIOUS FACILITY	E 04 86	REAR ADDITION 1961
109 N 400 EAST	D	0/0 1.5	c. 1975	REGULAR BRICK	POST-WWII: OTHER	BOXCAR APT. MULTIPLE DWELLING	04	4 UNITS; ADDRESS: 109-117 N
145 N 400 EAST	В	0/0 1	c. 1955	STRIATED BRICK	RANCH/RAMBLER (GEN.)	RANCH WITH GARAGE SINGLE DWELLING	04	NOW DUPLEX?
200 N 400 EAST	В	1/0 1	c. 1955	STRIATED BRICK	RANCH/RAMBLER (GEN.)	RANCH WITH GARAGE SINGLE DWELLING	04	

<sup>?=</sup>approximate addressEvaluation Codes: A=eligible/architecturally significant B=eligible C=ineligible/altered D=ineligible/out of period U=undetermined/lack of info X=demolished



245 N 400 East B



248 N 400 East B



271 N 400 East A



287 N 400 East B



296 N 400 East B



310 N 400 East B



310 N 400 East (wall)



315 N 400 East B



340 N 400 East C



345 N 400 East B



355 N 400 East A



360 N 400 East B

Address/ Property Name	Eval./ Ht	OutB N/C	Yr.(s) Built	Materials	Styles	Plan (Type)/ Orig. Use	Survey Year RLS/ILS/Gen	
245 N 400 EAST	В	0/0 1	c. 1955	STRIATED BRICK	EARLY RANCH (GEN.)	EARLY RANCH WITH SINGLE DWELLING	04	
248 N 400 EAST	В	1/0 1	c. 1945	STRIATED BRICK	POST-WWII: OTHER	OTHER LATE 20TH C. SINGLE DWELLING	04	NEW PORCH IN PROGRESS
271 N 400 EAST	A	0/0 1	c. 1950	STRIATED BRICK	EARLY RANCH (GEN.)	EARLY RANCH WITH SINGLE DWELLING	04	
287 N 400 EAST	В	0/0 1	c. 1955	STRIATED BRICK	RANCH/RAMBLER (GEN.)	RANCH WITH GARAGE SINGLE DWELLING	04	
296 N 400 EAST	В	0/0 1	c. 1955	STRIATED BRICK	RANCH/RAMBLER (GEN.)	RANCH WITH GARAGE SINGLE DWELLING	04	
310 N 400 EAST	В	0/0	c. 1894	STUCCO/PLASTER	CLASSICAL: OTHER	HALL-PARLOR	-	NICE COBBLESTONE RETAINING WALL IN FRONT
BOYNTON, JOSEPH HYRUM,		1.5				SINGLE DWELLING	93	
315 N 400 EAST	В	0/1	c. 1940	STUCCO/PLASTER	20TH CENTURY: OTHER	OTHER RESIDENTIAL	04	
		1.5				SINGLE DWELLING		
340 N 400 EAST	С	0/0 1	c. 1945	ALUM./VINYL SIDING	MINIMAL TRADITIONAL	WWII-ERA COTTAGE SINGLE DWELLING	04	
345 N 400 EAST	В	0/0	c. 1890	STUCCO/PLASTER	VICTORIAN: OTHER	FOURSQUARE (BOX)	04	ENCLOSED ENTRY
WARWICK, RICHARD HOUSE		1				SINGLE DWELLING	93	
355 N 400 EAST	A	0/1	c. 1945	STRIATED BRICK	ENGLISH COTTAGE MINIMAL TRADITIONAL	PERIOD COTTAGE	04	
		1				SINGLE DWELLING		
360 N 400 EAST	В	1/0	c. 1950	STUCCO/PLASTER	MINIMAL TRADITIONAL	WWII-ERA COTTAGE	04	NICE STONE RETAINING WALL IN FRONT
		1				SINGLE DWELLING		



360 N 400 East (wall)



390 N 400 East B



390 N 400 East (alternate view)



54 S 400 East B



77 S 400 East B



99 S 400 East B



110 S 400 East A



135 S 400 East C



146 S 400 East B



175 S 400 East A



? 177 S 400 East B



204 S 400 East B

				Otun Si	aie Misioric I reservation s	Jjjice		
Address/ Property Name	Eval./ Ht	OutB N/C	Yr.(s) Built	Materials	Styles	Plan (Type)/ Orig. Use	Survey Y RLS/ILS/0	ear Comments/ Gen NR Status
390 N 400 EAST	В	0/0	c. 195	9 STUCCO/PLASTER	MODERN: OTHER	CHURCH/MEETINGHOUS!	E 04	FORMER LDS WARD? NOW GRACE BAPTIST CHURCH
BOUNTIFUL THIRD WARD		L				ALLEGIO CO TITOLITA		
54 S 400 EAST	В	0/1 1	c. 192	5 STRIATED BRICK	BUNGALOW	BUNGALOW SINGLE DWELLING	04	
55 S 400 EAST	D	0/0	c. 200	0 ALUM./VINYL SIDING	LATE 20TH CENT:OTHER	OTHER LATE 20TH C.	04	RLS 04 PHOTO ON ERRATA SHEET
		1		REGULAR BRICK		SINGLE DWELLING		
77 S 400 EAST	В	1/1 1	c. 195	5 REGULAR BRICK	EARLY RANCH (GEN.)	EARLY RANCH / SINGLE DWELLING	04	
99 S 400 EAST	В	1/0 1	c. 191	5 ROCK-FACED CONC. B	LKBUNGALOW	BUNGALOW SINGLE DWELLING	04	
110 S 400 EAST	A	2/1	c. 194	5 STRIATED BRICK	ENGLISH COTTAGE MINIMAL TRADITIONAL	PERIOD COTTAGE	04	
		1.5				SINGLE DWELLING		
135 S 400 EAST	С	0/0	c. 192	0 WOOD:OTHER/UNDEF ALUM./VINYL SIDING	BUNGALOW VICTORIAN: OTHER	BUNGALOW	04	NEW FAÇADE & OTHER CHANGES
		1				SINGLE DWELLING		
146 S 400 EAST	В	0/1 1	c. 195	9 STRIATED BRICK	RANCH/RAMBLER (GEN.)	RANCH / RAMBLER SINGLE DWELLING	04	
175 S 400 EAST	A	0/0 1	c. 191	0 REGULAR BRICK	BUNGALOW	FOURSQUARE (BOX) SINGLE DWELLING	04	FRAME RESIDENCE IN REAR
? 177 S 400 EAST	В	0/0 1	c. 191	5 CLAPBOARD SIDING	20TH CENTURY: OTHER	OTHER RESIDENTIAL SINGLE DWELLING	04	REAR OF 175 S
204 S 400 EAST	В	2/0	c. 190	5 REGULAR BRICK	BUNGALOW VICTORIAN: OTHER	OTHER RESIDENTIAL	04	
		1				SINGLE DWELLING		

<sup>?=</sup>approximate addressEvaluation Codes: A=eligible/architecturally significant B=eligible C=ineligible/altered D=ineligible/out of period U=undetermined/lack of info X=demolished



210-242 S 400 East B



235 S 400 East B



265 S 400 East B



280 S 400 East B



295 S 400 East B



298 S 400 East C



315 S 400 East A



350 S 400 East D



350 S 400 East (rear)



401 S 400 East #1 D



401 S 400 East (side additions)



460-480 S 400 East

Address/ Property Name		OutB	Yr.(s)	Materials	Styles	Plan (Type)/ Orig. Use	Survey Year RLS/ILS/Ger	r Comments/ n NR Status
	Ht	N/C	Built					
210 S 400 EAST	В	0/0 1	c. 1959	REGULAR BRICK	EARLY RANCH (GEN.)	OTHER APT./HOTEL MULTIPLE DWELLING	04	4 UNITS; ADDRESS: 210-242 S
235 S 400 EAST	В	0/0 1	c. 1890 c. 1940	STUCCO/PLASTER	VICTORIAN: OTHER	CROSSWING SINGLE DWELLING	04	EXPANDED IN 1940s?
265 S 400 EAST	В	1/0 1	c. 1959	REGULAR BRICK	RANCH/RAMBLER (GEN.)	RANCH WITH GARAGE SINGLE DWELLING	04	
280 S 400 EAST	В	0/0	c. 1950	REGULAR BRICK	EARLY RANCH (GEN.)	EARLY RANCH /	04	SIDING IN PROGRESS 2004
		1		ALUM./VINYL SIDING		SINGLE DWELLING		
295 S 400 EAST	В	1/1 1	c. 1955	REGULAR BRICK	EARLY RANCH (GEN.)	EARLY RANCH / SINGLE DWELLING	04	
298 S 400 EAST	С	0/0	c. 1920	ALUM./VINYL SIDING	BUNGALOW	BUNGALOW	04	
		1		ASPHALT SIDING	VICTORIAN: OTHER	SINGLE DWELLING		
315 S 400 EAST	A	1/0 1	c. 1950	REGULAR BRICK	EARLY RANCH (GEN.)	EARLY RANCH / SINGLE DWELLING	04	
350 S 400 EAST	D	0/0 1.5	c. 1985	REGULAR BRICK	LATE 20TH CENT:OTHER	OTHER MEDICAL BUSINESS/OF	04	
401 S 400 EAST	D	0/0	c. 1990	REGULAR BRICK STUCCO/PLASTER	LATE 20TH CENT:OTHER	OTHER	04	
SOUTH DAVIS COMMUNITY		3		· · · <del> · ·</del>		HOSPITAL		
460 S 400 EAST	D	0/0	c. 1995	STUCCO/PLASTER CONCRETE: OTHER	MODERN: OTHER	OTHER	04	ADDRESS: 460-480 S
		3		CONCRETE, OTHER		MEDICAL BUSINESS/OF		

<sup>?=</sup>approximate addressEvaluation Codes: A=eligible/architecturally significant B=eligible C=ineligible/altered D=ineligible/out of period U=undetermined/lack of info X=demolished

**400 NORTH** 



9 E 400 North D



17 E 400 North D



44 E 400 North B



78 E 400 North A



115 E 400 North C



118 E 400 North A



121 E 400 North C



134 E 400 North B



142 E 400 North B



143 E 400 North D



150-152 E 400 North D

Address/ Property Name	Eval./ (	OutB N/C	Yr.(s) Built	Materials	Styles	Plan (Type)/ Orig. Use	Survey Year RLS/ILS/Gen	Comments/ NR Status
9 E 400 NORTH		0/0 1	c. 1980	REGULAR BRICK	LATE 20TH CENT:OTHER	OTHER EDUCATION (GEN.)	04	
17 E 400 NORTH		0/0 .5	c. 1970	ALUM./VINYL SIDING	LATE 20TH CENT:OTHER	OTHER APT./HOTEL MULTIPLE DWELLING	04	PARK PLACE CONDOS
44 E 400 NORTH	В	0/0 1	c. 1936	ALUM./VINYL SIDING	PERIOD REVIVAL: OTHER	OTHER RESIDENTIAL SINGLE DWELLING	04	NOW NEWMAN'S ANTIQUES
78 E 400 NORTH	Α	1/0	1929	STUCCO/PLASTER	PERIOD REVIVAL: OTHER COLONIAL REVIVAL	PERIOD COTTAGE	04	
		1				SINGLE DWELLING	86	
115 E 400 NORTH	C	0/0 1	c. 1955	REGULAR BRICK	POST-WWII: OTHER	OTHER RESIDENTIAL SINGLE DWELLING	04	LARGE SIDE ADDITION & GARAGE
118 E 400 NORTH	Α	2/0 1	c. 1940	STRIATED BRICK	MINIMAL TRADITIONAL	WWII-ERA COTTAGE SINGLE DWELLING	04	
121 E 400 NORTH	С	1/0	c. 1930	ALUM./VINYL SIDING	20TH CENTURY: OTHER	OTHER RESIDENTIAL	04	
		1				SINGLE DWELLING		
134 E 400 NORTH	В	0/1	c. 1945	STRIATED BRICK	MINIMAL TRADITIONAL ENGLISH COTTAGE	WWII-ERA COTTAGE	04	
		1				SINGLE DWELLING		
142 E 400 NORTH	В	0/1	c. 1900	ASBESTOS SIDING	VICTORIAN: OTHER	OTHER RESIDENTIAL		CORNICE RETURNS MAY BE OLDER THAN IT LOOKS
					MINIMAL TRADITIONAL GREEK REVIVAL			
143 E 400 NORTH	D	1 0/0 1	c. 1945 c. 1985	REGULAR BRICK	LATE 20TH CENT:OTHER	SINGLE DWELLING COMM./INDUSTRIAL BUSINESS/OFFICE	04	
150 E 400 NORTH	D	0/0	c. 1980	REGULAR BRICK WOOD:OTHER/UNDEF	LATE 20TH CENT:OTHER	DOUBLE HOUSE /	04	ADDRESS: 150-152 E
		2		, COD.O HILLO CHOLI		MULTIPLE DWELLING		



162 E 400 North C



165 E 400 North B



168 E 400 North C



171 E 400 North B



196 E 400 North B



206 E 400 North C



207 E 400 North A



221 E 400 North B



230 E 400 North D



235 E 400 North B



250 E 400 North D



260 E 400 North, #1-3 D

Address/ Property Nam	ne	Eval./			r.(s)	Materials	Styles	Plan (Type)/ Orig. Use	Survey Year RLS/ILS/Gen	Comments/ NR Status
		Ht	N/C	В	uilt					
162 E	400 NORTH	C	0/0	c.	1920	ALUM./VINYL SIDING IMITATION STONE	POST-WWII: OTHER BUNGALOW	BUNGALOW	04	ALTERED BUNGALOW
165 E	400 NORTH	В	1 0/1 1	c.	1945	ASBESTOS SIDING	MINIMAL TRADITIONAL	SINGLE DWELLING WWII-ERA COTTAGE SINGLE DWELLING	04	
168 E	400 NORTH	С	1/0	c.	1905	STONE:OTHER/UNDEF. ALUM./VINYL SIDING	VICTORIAN: OTHER	CROSSWING	04	
171 E	400 NORTH	В	1 0/1	c.	1945	ALUM./VINYL SIDING	EARLY RANCH (GEN.)	SINGLE DWELLING EARLY RANCH /	04	OLD GARAGE
187 E	400 NORTH	X	1 0/	c.	1915	REGULAR BRICK	BUNGALOW VERNACULAR	SINGLE DWELLING BUNGALOW	04	
196 E	400 NORTH	В	1 0/1	c.	1905	ALUM./VINYL SIDING	VICTORIAN ECLECTIC GREEK REVIVAL	RESIDENTIAL (GEN.) CROSSWING	04	
			1				•	SINGLE DWELLING		
206 E	400 NORTH	С	0/0 1	c.	1920	ALUM./VINYL SIDING	BUNGALOW	BUNGALOW SINGLE DWELLING	04	NEW SIDING
207 E	400 NORTH	Α	0/0	c.	1910	REGULAR BRICK ROCK-FACED CONC. BI	BUNGALOW LK	BUNGALOW	04	
			1					SINGLE DWELLING		
221 E	400 NORTH	В	0/1 1	c.	1955	ALUM./VINYL SIDING	RANCH/RAMBLER (GEN.)	RANCH WITH GARAGE SINGLE DWELLING	04	
230 E	400 NORTH	D	0/0 1	c.	1970	STRIATED BRICK	SHED	OTHER LATE 20TH C. SINGLE DWELLING	04	
235 E	400 NORTH	В	0/1 1	c.	1950	STRIATED BRICK	EARLY RANCH (GEN.)	EARLY RANCH WITH SINGLE DWELLING	04	
250 E	400 NORTH	В	0/0 1	c.	1950	SHIP-LAP SIDING	EARLY RANCH (GEN.)	EARLY RANCH / SINGLE DWELLING	04	
260 E	400 NORTH	D	0/0	c.	2000	ALUM./VINYL SIDING REGULAR BRICK	LATE 20TH CENT:OTHER	ROW HOUSE	04	3 UNITS #1-3
			2					MULTIPLE DWELLING		



260 E 400 North, #4-5



263 E 400 North B



270 E 400 North B



285 E 400 North B



290 E 400 North B



299 E 400 North C



360 E 400 North B



375 E 400 North A



380 E 400 North B



383 E 400 North B



385-391 E 400 North D



393-399 E 400 North D

Address/		Eval./	OutB	Yr.(s)	Motoviole	Styles	Plan (Type)/ Orig. Use	Survey Year RLS/ILS/Ger	Comments/ NR Status
Property Na	ıme	Ht	N/C	Built	Materials	Styles	Orig. Use	KLS/ILS/GCI	1 AK Status
? 260 E	400 NORTH	D	0/0	c. 2000	REGULAR BRICK ALUM./VINYL SIDING	LATE 20TH CENT:OTHER	ROW HOUSE	04	2 UNITS #4-5
			2		ALUMIN THE SIDING		MULTIPLE DWELLING		
263 E	400 NORTH	В	0/0 1	c. 1959	STRIATED BRICK	RANCH/RAMBLER (GEN.)	RANCH WITH GARAGE SINGLE DWELLING	04	
270 E	400 NORTH	В	0/1	c. 1940	WOOD:OTHER/UNDEF	20TH CENTURY: OTHER	OTHER RESIDENTIAL	04	
			1				SINGLE DWELLING		
285 E	400 NORTH	В	1/1 1	1949	STRIATED BRICK	EARLY RANCH (GEN.)	EARLY RANCH / SINGLE DWELLING	04	
290 E	400 NORTH	В	0/1	c. 1959	REGULAR BRICK IMITATION STONE	RANCH/RAMBLER (GEN.)	RANCH / RAMBLER	04	
			1		IMITATION STONE		SINGLE DWELLING		
299 E	400 NORTH	С	1/0	c. 1898	B ALUM./VINYL SIDING	VICTORIAN ECLECTIC	CENTRAL BLK W/ PROJ	04	NEW SIDING & OTHER CHANGES
JOSEPH AN	D MARY HEPWORT	Ή	1.5				SINGLE DWELLING	93	
360 E	400 NORTH	В	1/0 1	c. 195	5 STRIATED BRICK	RANCH/RAMBLER (GEN.)	RANCH / RAMBLER SINGLE DWELLING	04	
375 E	400 NORTH	A	0/1 1	c. 191:	5 REGULAR BRICK	BUNGALOW	BUNGALOW SINGLE DWELLING	04	
380 E	400 NORTH	В	0/0 1	c. 1920	) STUCCO/PLASTER	20TH CENTURY: OTHER	OTHER RESIDENTIAL SINGLE DWELLING	04	
383 E	400 NORTH	В	0/1	c. 194	5 CLAPBOARD SIDING	MINIMAL TRADITIONAL	WWII-ERA COTTAGE	04	
			1				SINGLE DWELLING		
385 E	400 NORTH	D	0/0 2	c. 197	5 REGULAR BRICK	LATE 20TH CENT:OTHER	ROW HOUSE MULTIPLE DWELLING	04	ADDRESS 385-391 E; CONDOS
393 E	400 NORTH	D	0/0 2	c. 197	5 REGULAR BRICK	LATE 20TH CENT:OTHER	ROW HOUSE MULTIPLE DWELLING	04	ADDRESS: 393-399 E; CONDOS



10 W 400 North



29 W 400 North C



30 W 400 North D



45 W 400 North B



55 W 400 North B



65 W 400 North B



100 W 400 North



125 W 400 North B



139 W 400 North B



149 W 400 North B



? 150 W 400 North



161 W 400 North D

Address/ Property Name	Eval./	OutB	Y	r.(s)	Materials	Styles	Plan (Type)/ Orig. Use	Survey Year RLS/ILS/Gen	Comments/ NR Status
Troperty Name	Ht	N/C	В	uilt		•	C		
10 W 400 NORTH	D	1/0 1	c.	1985	REGULAR BRICK	LATE 20TH CENT:OTHER	OTHER CHURCH SCHOOL	04	LDS SEMINARY
29 W 400 NORTH	С	0/0	c.	1950	CONCRETE BLOCK ALUM./VINYL SIDING	OTHER/UNCLEAR STYLE	1-PART BLOCK	04	FAÇADE ALTERED
		1					BUSINESS/OFFICE		
30 W 400 NORTH BOUNTIFUL JUNIOR HIGH	D	0/0 2	c.	1999	REGULAR BRICK	MODERN: OTHER	MODERN SCHOOL SCHOOL	04	NEW SCHOOL
45 W 400 NORTH	В	0/0 1	c.	1950	CONCRETE BLOCK	OTHER/UNCLEAR STYLE	1-PART BLOCK BUSINESS/OFFICE	04	
55 W 400 NORTH	В	0/1 1	c.	1940	REGULAR BRICK	MINIMAL TRADITIONAL	WWII-ERA COTTAGE SINGLE DWELLING	04	CONVERTED GARAGE IN REAR
65 W 400 NORTH	В	1/0 1	c.	1945	REGULAR BRICK	EARLY RANCH (GEN.)	EARLY RANCH / SINGLE DWELLING	04	
100 W 400 NORTH	В	0/0	c.	1854	SAWED LOGS	VERNACULAR	SINGLE CELL	04	LOG CABIN MOVED TO BOUNTIFUL CITY PARK
WILLEY, JEREMIAH AND		1			ROUND LOGS		SINGLE DWELLING	93	
125 W 400 NORTH	В	0/0 1	c.	1950	REGULAR BRICK	MINIMAL TRADITIONAL	WWII-ERA COTTAGE SINGLE DWELLING	04	
139 W 400 NORTH	В	0/0 1	c.	1945	STRIATED BRICK	EARLY RANCH (GEN.)	EARLY RANCH / SINGLE DWELLING	04	
149 W 400 NORTH	В	0/1	c.	1925	STUCCO/PLASTER	BUNGALOW	BUNGALOW	04	HISTORIC PORCH ENCLOSURE?
? 150 W 400 NORTH BOUNTIFUL CITY PARK	D	1 0/0	c.		NOT APPLICABLE	NOT APPLICABLE	SINGLE DWELLING OTHER/UNDEFINED PARK/PLAZA	04	
161 W 400 NORTH	D	0/0 1.5	c.	1975	REGULAR BRICK	RANCH/RAMBLER (GEN.)	OTHER LATE 20TH C. SINGLE DWELLING	04	



171-175 W 400 North



225 W 400 North B



36-38 E 400 South B



40 E 400 South B



45-51 E 400 South B



400 SOUTH

48 E 400 South D



55 E 400 South C



57 E 400 South B



60 E 400 South C



73-75 E 400 South B



80 E 400 South B

	,		<b>T</b> 7 /		are misione i reservation c	••	Survey Year	Comments/
Address/ Property Name	Eval./	OutB	Yr.(s	) Materials	Styles	Plan (Type)/ Orig. Use	RLS/ILS/Gen	
Troperty Name	Ht	N/C	Built					
171 W 400 NORTH	В	0/0 1	c. 19	59 STRIATED BRICK	RANCH/RAMBLER (GEN.)	DOUBLE HOUSE / MULTIPLE DWELLING	04	ADDRESS: 171-175 W
206 W 400 NORTH	X	0/ 1	c. 19	20 ASBESTOS SIDING	BUNGALOW	BUNGALOW RESIDENTIAL (GEN.)	04	
225 W 400 NORTH	В	0/0 1	c. 19	55 STRIATED BRICK	EARLY RANCH (GEN.)	EARLY RANCH / SINGLE DWELLING	04	
36 E 400 SOUTH	В	0/0	c. 19	59 ROMAN BRICK ROCK-FACED BRICK	MODERN: OTHER	1-PART BLOCK	04	
		1		CONCRETE BLOCK		BUSINESS/OFFICE		
40 E 400 SOUTH	В	0/1 1	c. 19	50 ASBESTOS SIDING	MINIMAL TRADITIONAL	WWII-ERA COTTAGE SINGLE DWELLING	04	
45 E 400 SOUTH	В	0/0	c. 19	59 ROMAN BRICK	MODERN: OTHER	1-PART BLOCK		ADDRESS: 45-51 E; ATTACHED TO RESIDENCE AT 55 E
48 E 400 SOUTH	D	1 0/0	c. 19	ROCK-FACED BRICK CONCRETE BLOCK 70 CONCRETE BLOCK	MODERN: OTHER	BUSINESS/OFFICE OTHER BUSINESS/OFFICE	04	
	0	1	1.0	AS ALLDA MIDINI CIDDIC	EADLY DANIOU (GEN.)	EARLY RANCH /	04	ATTACHED TO 45 E
55 E 400 SOUTH	С	0/0 1	c. 19	45 ALUM./VINYL SIDING	EARLY RANCH (GEN.)	SINGLE DWELLING	04	ATTACIED TO TO E
57 E 400 SOUTH	В	0/0 1	c. 19	35 STRIATED BRICK	ENGLISH COTTAGE	PERIOD COTTAGE SINGLE DWELLING	04	
60 E 400 SOUTH	С	1/0 1	c. 19	50 ALUM./VINYL SIDING	MINIMAL TRADITIONAL	WWII-ERA COTTAGE SINGLE DWELLING	04	NEW SIDING
73 E 400 SOUTH	В	0/0 1	c. 19	59 REGULAR BRICK	RANCH/RAMBLER (GEN.)	OTHER BUSINESS/OFFICE	04	ADDRESS: 73-75
80 E 400 SOUTH	В	1/1 1	c. 19	59 REGULAR BRICK	EARLY RANCH (GEN.)	EARLY RANCH / SINGLE DWELLING	04	



107 E 400 South



111 E 400 South B



128-130 E 400 South D



135-139 E 400 South B



140 E 400 South B



145 E 400 South B



150 E 400 South B



155 E 400 South B



163 E 400 South B



175 E 400 South B



196 E 400 South A



196 E 400 South (fireplace)

Address/ Property Name	Eval./ Ht	OutB N/C	Yr.(s) Built	Materials	Styles	Plan (Type)/ Orig. Use	Survey Year RLS/ILS/Gen	Comments/ NR Status
107 E 400 SOUTH	A	0/0 1	c. 1940	REGULAR BRICK	ENGLISH COTTAGE	PERIOD COTTAGE SINGLE DWELLING	04	
111 E 400 SOUTH	В	0/0 1	c. 1955	REGULAR BRICK	EARLY RANCH (GEN.)	EARLY RANCH / SINGLE DWELLING	04	
128 E 400 SOUTH	D	0/0 1	c. 1980	REGULAR BRICK	RANCH/RAMBLER (GEN.)	DOUBLE HOUSE / MULTIPLE DWELLING	04	ADDRESS: 128-130 E
135 E 400 SOUTH	В	0/0	c. 1955	STRIATED BRICK	RANCH/RAMBLER (GEN.)	RANCH / RAMBLER		NOW DUPLEX; ADDRESS: 135-139 S; NEW PORCH UNDER CONSTRUCTION 2004
		1				SINGLE DWELLING		
140 E 400 SOUTH	В	0/1 1	c. 1950	STRIATED BRICK	EARLY RANCH (GEN.)	EARLY RANCH / SINGLE DWELLING	04	
145 E 400 SOUTH	В	0/0 1	c. 1959	STRIATED BRICK	EARLY RANCH (GEN.)	EARLY RANCH WITH SINGLE DWELLING	04	
150 E 400 SOUTH	В	0/1 1	c. 1955	ALUM./VINYL SIDING	RANCH/RAMBLER (GEN.)	RANCH / RAMBLER SINGLE DWELLING	04	
155 E 400 SOUTH	В	1/1	c. 1945	REGULAR BRICK	PERIOD REVIVAL: OTHER	WWII-ERA COTTAGE	04	
		1			MINIMAL TRADITIONAL	SINGLE DWELLING		
163 E 400 SOUTH	В	0/1 1	c. 1935	ALUM./VINYL SIDING	ENGLISH COTTAGE	PERIOD COTTAGE SINGLE DWELLING	04	
175 E 400 SOUTH	В	0/1 1	c. 1940	STUCCO/PLASTER	EARLY RANCH (GEN.)	EARLY RANCH / SINGLE DWELLING	04	
196 E 400 SOUTH	Α	0/0	c. 1930	HEWN LOGS OTHER	VERNACULAR	SINGLE CELL	04	BOY SCOUT CABN
		1				CAMP/SEASONAL		



225 E 400 South B



235 E 400 South C



236 E 400 South B



244 E 400 South B



255 E 400 South



265 E 400 South B



266 E 400 South B



279 E 400 South B



289 E 400 South



315 E 400 South D



30 W 400 South A



33 W 400 South

		Club State Historic Preservation Office										
Address/ Property Nam	ne	Eval./	OutB	Yı	r.(s)	Materials	Styles	Plan (Type)/ Orig. Use	Survey Year RLS/ILS/Gen			
		Ht	N/C	Built								
225 E	400 SOUTH	В	0/1	c.	1940	ALUM./VINYL SIDING	20TH CENTURY: OTHER	OTHER RESIDENTIAL	04			
			1					SINGLE DWELLING				
235 E	400 SOUTH	C	0/1	c.	1940	ALUM./VINYL SIDING	POST-WWII: OTHER	OTHER RESIDENTIAL	04			
			1					SINGLE DWELLING				
236 E	400 SOUTH	В	1/0 1	c.	1955	STRIATED BRICK	EARLY RANCH (GEN.)	EARLY RANCH / SINGLE DWELLING	04			
244 E	400 SOUTH	В	0/0 1	c.	1955	STRIATED BRICK	EARLY RANCH (GEN.)	EARLY RANCH / SINGLE DWELLING	04			
255 E	400 SOUTH	С	0/0	c.	1925	ALUM./VINYL SIDING	LATE 20TH CENT:OTHER	OTHER RESIDENTIAL		OLD HOUSE INSIDE?; BUNGALOW NOTED ON 86 RLS		
			1.5					SINGLE DWELLING				
265 E	400 SOUTH	В	1/1 1	c.	1945	ALUM./VINYL SIDING	MINIMAL TRADITIONAL	WWII-ERA COTTAGE SINGLE DWELLING	04			
266 E	400 SOUTH	В	0/0 1	c.	1935	ASBESTOS SIDING	PERIOD REVIVAL: OTHER	PERIOD COTTAGE SINGLE DWELLING	04			
279 E	400 SOUTH	В	1/0 1	c.	1959	REGULAR BRICK	EARLY RANCH (GEN.)	EARLY RANCH / SINGLE DWELLING	04			
289 E	400 SOUTH	D	0/0 1	c.	1965	REGULAR BRICK	RANCH/RAMBLER (GEN.)	RANCH WITH GARAGE SINGLE DWELLING	04			
315 E	400 SOUTH	D	0/0 1.5	c.	1965	REGULAR BRICK	SPLIT LEVEL (GEN.)	SPLIT LEVEL SINGLE DWELLING	04			
30 W	400 SOUTH	A	0/1 1.5	c.	1930	REGULAR BRICK	PERIOD REVIVAL: OTHER	CAPE COD SINGLE DWELLING	04			
33 W	400 SOUTH	В	0/1 1	c.	1950	REGULAR BRICK	EARLY RANCH (GEN.)	EARLY RANCH / SINGLE DWELLING	04			

<sup>?=</sup>approximate addressEvaluation Codes: A=eligible/architecturally significant B=eligible C=ineligible/altered D=ineligible/out of period U=undetermined/lack of info X=demolished



50 W 400 South B



? 60 W 400 South D



70 W 400 South B



75 W 400 South B



85 W 400 South



128 W 400 South C



138 W 400 South B



145 W 400 South B



148 W 400 South B



148 W 400 South (granary?)



155 W 400 South B



160 W 400 South C

Address/ Property Name	Eval./ Ht	OutB N/C	Yr.(s) Built	Materials	Styles	Plan (Type)/ Orig. Use	Survey Year RLS/ILS/Gen	Comments/ NR Status
50 W 400 SOUTH	В	0/1 1	c. 1945	REGULAR BRICK	MINIMAL TRADITIONAL	WWII-ERA COTTAGE SINGLE DWELLING	04	
? 60 W 400 SOUTH	D	0/0 1	c. 1990	ALUM./VINYL SIDING	OTHER/UNCLEAR STYLE	OTHER WAREHOUSE	04	STORAGE GARAGE
70 W 400 SOUTH	В	1/0 1	c. 1945	REGULAR BRICK	MINIMAL TRADITIONAL	WWII-ERA COTTAGE SINGLE DWELLING	04	
75 W 400 SOUTH	В	1/0 1	c. 1945	ALUM./VINYL SIDING	MINIMAL TRADITIONAL	WWII-ERA COTTAGE SINGLE DWELLING	04	
85 W 400 SOUTH	В	0/0 1	c. 1955	STRIATED BRICK	RANCH/RAMBLER (GEN.)	EARLY RANCH / SINGLE DWELLING	04	
128 W 400 SOUTH	С	1/0	c. 1950	STONE:OTHER/UNDEF ALUM./VINYL SIDING	. MINIMAL TRADITIONAL	WWII-ERA COTTAGE SINGLE DWELLING	04	
138 W 400 SOUTH	В	1 0/1 1	c. 1945	5 ALUM./VINYL SIDING	MINIMAL TRADITIONAL	WWII-ERA COTTAGE SINGLE DWELLING	04	HISTORIC SIDING?
145 W 400 SOUTH	В	0/1 1	c. 1950	REGULAR BRICK	EARLY RANCH (GEN.)	EARLY RANCH / SINGLE DWELLING	04	
148 W 400 SOUTH	В	1/1	c. 1890	) REGULAR BRICK	VICTORIAN ECLECTIC	CROSSWING		OLD BRICK GRANRY ON SIDE; ALSO LARGE ADDITION
		1				SINGLE DWELLING		
155 W 400 SOUTH	В	0/1 1	c. 1955	5 REGULAR BRICK	EARLY RANCH (GEN.)	EARLY RANCH / SINGLE DWELLING	04	
160 W 400 SOUTH	С	1/0	c. 1930	CLAPBOARD SIDING	BUNGALOW	BUNGALOW	04	ALTERED BUNGALOW
		1		ALUM./VINYL SIDING	POST-WWII: OTHER	SINGLE DWELLING		



165 W 400 South В



170 W 400 South



170 W 400 South (rear)





43-45 E 500 South



47-79 E 500 South



74 E 500 South D



95 E 500 South D



127 E 500 South Α



132 E 500 South



137 E 500 South



155 E 500 South

Address/ Property Name	Eval./ Ht	OutB N/C	Yr.(s Built	Materials	Styles	Plan (Type)/ Orig. Use	Survey Year RLS/ILS/Gen	
165 W 400 SOUTH	В	0/1 1	c. 19	45 ALUM./VINYL SIDING	MINIMAL TRADITIONAL	WWII-ERA COTTAGE SINGLE DWELLING	04	
170 W 400 SOUTH	Α	0/0	c. 18	72 COBBLESTONE	VICTORIAN: OTHER	CHURCH/MEETINGHOUSI		NOW ROCK MANOR; ENLARGED FROM ORIGINAL
		1			PERIOD REVIVAL: OTHER	RELIGIOUS (GENERAL)		
43 E 500 SOUTH	D	0/0	c. 19	95 CONCRETE BLOCK	OTHER/UNCLEAR STYLE	1-PART BLOCK		GREAT HARVEST BREAD COMPANY/KEVA JUICE; ADDRESS: 43-45 E
		1				BUSINESS/OFFICE		
47 E 500 SOUTH	D	0/0 1	c. 19	95 CONCRETE BLOCK	OTHER/UNCLEAR STYLE	COMMERCIAL COURT BUSINESS/OFFICE	04	ADDRESS: 47-79 E
74 E 500 SOUTH	D	0/0 2	c. 19	95 REGULAR BRICK	OTHER/UNCLEAR STYLE	COMM./INDUSTRIAL BUSINESS/OFFICE	04	
95 E 500 SOUTH	D	0/0 1.5	c. 19	990 STUCCO/PLASTER	NEO-ECLECTIC: OTHER	OTHER RESTAURANT/TAVERN	04	
127 E 500 SOUTH	A	1/0	c. 19	220 REGULAR BRICK	BUNGALOW PRAIRIE SCHOOL	BUNGALOW	04	
		1				SINGLE DWELLING		
132 E 500 SOUTH	A	0/0 1	c. 19	P15 REGULAR BRICK	BUNGALOW	BUNGALOW SINGLE DWELLING	04	
137 E 500 SOUTH	В	1/0 1	c. 19	935 REGULAR BRICK	ENGLISH COTTAGE	PERIOD COTTAGE SINGLE DWELLING	04	
155 E 500 SOUTH	С	0/1 1	c. 19	940 ALUM./VINYL SIDING	EARLY RANCH (GEN.)	EARLY RANCH / SINGLE DWELLING	04	



160 E 500 South A



165 E 500 South C



172 E 500 South B



184 E 500 South B



197 E 500 South B



197 E 500 South (side)



197 E 500 South (rear)



198 E 500 South B



210-218 E 500 South D



220-226 E 500 South D



223 E 500 South D



237 E 500 South B

Address/ Property Name		val./	OutB	Y	r.(s)	Materials	Styles	Plan (Type)/ Orig. Use	Survey Year RLS/ILS/Gen	
Troperty Name		Ht	N/C	C Built			•	J		
160 E 5	500 SOUTH	A	1/0 1	c.	1915	REGULAR BRICK	BUNGALOW	BUNGALOW SINGLE DWELLING	04	
165 E 5	500 SOUTH	С	0/1 1	c.	1940	ALUM./VINYL SIDING	MINIMAL TRADITIONAL	WWII-ERA COTTAGE SINGLE DWELLING	04	
172 E	500 SOUTH	В	0/1	c.	1955	REGULAR BRICK	EARLY RANCH (GEN.)	EARLY RANCH /	04	
			1			STONE VENEER		SINGLE DWELLING		
184 E	500 SOUTH	В	0/1	c.	1925	STUCCO/PLASTER STONE VENEER	BUNGALOW COLONIAL REVIVAL	BUNGALOW	04	
			1			STONE VENEER	COLONIAL REVIVAL	SINGLE DWELLING		
	500 SOUTH ECOND LDS WARD	В	0/0		1917	REGULAR BRICK STUCCO/PLASTER	VICTORIAN ECLECTIC	CHURCH/MEETINGHOUS		NOW CANTERBURY RECEPTION CENTER
198 E :	500 SOUTH	В	1/0 1	c.	1905	STUCCO/PLASTER	VICTORIAN ECLECTIC	CROSSWING SINGLE DWELLING	04	GLASS PORCH ENCLOSURE
210 E	500 SOUTH	D	0/0 1.5	c.	1985	REGULAR BRICK	MODERN: OTHER	OTHER APT./HOTEL MULTIPLE DWELLING	04	ADDRESS: 210-218 E
220 E	500 SOUTH	D	0/0 1.5	c.	1985	REGULAR BRICK	MODERN: OTHER	OTHER APT./HOTEL MULTIPLE DWELLING	04	ADDRESS: 220-226 E
223 E	500 SOUTH	D	0/0 1	c.	1970	REGULAR BRICK	RANCH/RAMBLER (GEN.)	DOUBLE HOUSE / MULTIPLE DWELLING	04	
237 E	500 SOUTH	В	0/1 1	c.	1955	REGULAR BRICK	RANCH/RAMBLER (GEN.)	RANCH / RAMBLER SINGLE DWELLING	04	ADDRESS ALSO 235 E



251 E 500 South B



270 E 500 South B



290 E 500 South B



298 E 500 South B



302 E 500 South B



306 E 500 South B



311 E 500 South D



320 E 500 South B



345 E 500 South



350 E 500 South B



365 E 500 South B



380 E 500 South B

Address/ Property Name	Eval./		Yr.(s)	Materials	Styles	Plan (Type)/ Orig. Use	Survey Year RLS/ILS/Gen	Comments/ NR Status
	Ht	N/C	Built					
251 E 500 SOUTH	В	0/1 1	c. 1940	ALUM./VINYL SIDING	ENGLISH COTTAGE	PERIOD COTTAGE SINGLE DWELLING	04	
270 E 500 SOUTH	В	0/0 1	c. 1959	STRIATED BRICK	RANCH/RAMBLER (GEN.)	RANCH WITH GARAGE SINGLE DWELLING	04	
290 E 500 SOUTH	В	0/0	c. 1920	SHIP-LAP SIDING	20TH CENTURY: OTHER	OTHER RESIDENTIAL	04	LARGE REAR ADDITION
		1		ALUM./VINYL SIDING		SINGLE DWELLING		
298 E 500 SOUTH	В	1/0 1	c. 1935	STRIATED BRICK	ENGLISH COTTAGE	PERIOD COTTAGE SINGLE DWELLING	04	
302 E 500 SOUTH	В	1/1 1	c. 1959	REGULAR BRICK	RANCH/RAMBLER (GEN.)	RANCH / RAMBLER SINGLE DWELLING	04	
306 E 500 SOUTH	В	0/0 1	c. 1895	STUCCO/PLASTER	VICTORIAN ECLECTIC	CROSSWING SINGLE DWELLING	04	NOW FIRST COLONIAL
311 E 500 SOUTH	D	0/0 1	c. 1985	REGULAR BRICK	NEO-ECLECTIC: OTHER	COMMERCIAL COURT BUSINESS/OFFICE	04	
320 E 500 SOUTH	В	0/0 1	c. 1950	ASBESTOS SIDING	EARLY RANCH (GEN.)	EARLY RANCH / SINGLE DWELLING	04	
345 E 500 SOUTH	В	0/0	c. 1940	SHINGLE SIDING	COLONIAL REVIVAL	PERIOD COTTAGE	04	
		2		STRIATED BRICK		SINGLE DWELLING		
350 E 500 SOUTH	В	0/0 1	c. 1959	SHINGLE SIDING	RANCH/RAMBLER (GEN.)	RANCH / RAMBLER SINGLE DWELLING	04	
365 E 500 SOUTH	В	0/1 1	c. 1945	SHINGLE SIDING	MINIMAL TRADITIONAL	WWII-ERA COTTAGE SINGLE DWELLING	04	
380 E 500 SOUTH	В	0/0 2	c. 1959	REGULAR BRICK	POST-WWII: OTHER	OTHER LATE 20TH C. SINGLE DWELLING	04	

<sup>?=</sup>approximate addressEvaluation Codes: A=eligible/architecturally significant B=eligible C=ineligible/altered D=ineligible/out of period U=undetermined/lack of info X=demolished



390 E 500 South B



404-412 E 500 South B



444-456 E 500 South B



19 W 500 South D



21 W 500 South



30 W 500 South C



40 W 500 South



55 W 500 South D



70-74 W 500 South



90 W 500 South



90 W 500 South (rear)



100 W 500 South D

Address/	_	Eval./	OutB	Yr.(s)	Materials	Styles	Plan (Type)/ Orig. Use	Survey Year RLS/ILS/Gen	
Property Nam	e	Ht	N/C	Built	Watti iais	Styles			
390 E	500 SOUTH	В	0/0 1	c. 192	) STUCCO/PLASTER	VICTORIAN: OTHER	OTHER RESIDENTIAL SINGLE DWELLING	04	
404 E	500 SOUTH	В	0/0 1	c. 195	STRIATED BRICK	RANCH/RAMBLER (GEN.)	BOXCAR APT. MULTIPLE DWELLING	04	4 UNITS; ADDRESS: 404-412 E
444 E	500 SOUTH	В	0/0 1	c. 195	9 STRIATED BRICK	RANCH/RAMBLER (GEN.)	BOXCAR APT. MULTIPLE DWELLING	04	4 UNITS; ADDRESS: 444-456 E
19 W	500 SOUTH	D	0/0 1	c. 198	0 CONCRETE BLOCK	MODERN: OTHER	1-PART BLOCK BUSINESS/OFFICE	04	
21 W	500 SOUTH	С	0/0 1	c. 194	5 ALUM./VINYL SIDING	MINIMAL TRADITIONAL	WWII-ERA COTTAGE SINGLE DWELLING	04	NOW THE BARBER SALON
30 W	500 SOUTH	С	0/0	c. 195	0 STUCCO/PLASTER	OTHER/UNCLEAR STYLE	1-PART BLOCK		OLDER COMMERICAL BLOCK INSIDE?
			1		STONE VENEER		BUSINESS/OFFICE		
40 W	500 SOUTH	D	0/0 1	c. 199	0 CONCRETE BLOCK	OTHER/UNCLEAR STYLE	COMMERCIAL COURT SPECIALTY STORE	04	
55 W	500 SOUTH	D	0/0 1	c. 198	0 REGULAR BRICK	NEO-ECLECTIC: OTHER	OTHER RESTAURANT/TAVERN	04	DEE'S RESTAURANT
70 W	500 SOUTH	D	0/0	c. 198	0 STUCCO/PLASTER WOOD:OTHER/UNDEF	OTHER/UNCLEAR STYLE	COMMERCIAL COURT	04	ADDRESS: 70-74 W
			1		WOOD.OTTIEN UNDER		SPECIALTY STORE		
90 W	500 SOUTH	D	0/0 1	c. 198	5 REGULAR BRICK	MODERN: OTHER	OTHER BUSINESS/OFFICE	04	
100 W	500 SOUTH	D	0/0 1	c. 200	0 CONCRETE BLOCK	OTHER/UNCLEAR STYLE	COMM./INDUSTRIAL BUSINESS/OFFICE	04	HOLLYWOOD VIDEO



106 W 500 South D



130 W 500 South D



140-144 W 500 South D



152 W 500 South B



170 W 500 South D



174 W 500 South D



? 180 W 500 South D

**BRENTWOOD CIRCLE** 



195 W 500 South D



200 W 500 South D



210 W 500 South D



510 S Brentwood Circle B

Address/ Property Name	Eval./ Ht	OutB N/C	Yr.(s) Built	Materials	Styles	Plan (Type)/ Orig. Use	Survey Year RLS/ILS/Gen	
106 W 500 SOUTH	D	0/0 2	c. 1985	REGULAR BRICK	MODERN: OTHER	OTHER MEDICAL BUSINESS/OFC	04	
130 W 500 SOUTH	D	0/0	c. 2000	CONCRETE BLOCK STONE VENEER	OTHER/UNCLEAR STYLE	1-PART BLOCK BUSINESS/OFFICE	04	CUTLER'S
140 W 500 SOUTH	D	0/0	c. 2000	CONCRETE BLOCK STONE VENEER	OTHER/UNCLEAR STYLE	COMMERCIAL COURT SPECIALTY STORE	04	ADDRESS: 140-144 W
152 W 500 SOUTH	В	0/0	c. 1950	REGULAR BRICK	MINIMAL TRADITIONAL	WWII-ERA COTTAGE SINGLE DWELLING	04	NOW COMMERCIAL
170 W 500 SOUTH	D	0/0 1	c. 1975	REGULAR BRICK	POST-WWII: OTHER	OTHER SPECIALTY STORE	04	MRS. CAVANAUGH'S CHOCOLATES
174 W 500 SOUTH	D	0/0 1	c. 1975	REGULAR BRICK	POST-WWII: OTHER	OTHER COMMERCIAL (GEN.)	04	PART OF MRS. CAVANAUGH'S
? 180 W 500 SOUTH	D	0/0 1	c. 1995	REGULAR BRICK	OTHER/UNCLEAR STYLE	OTHER SERVICE STATION	04	
195 W 500 SOUTH	D	0/0 1	c. 2000	CONCRETE BLOCK	OTHER/UNCLEAR STYLE	DRIVE-IN RESTAURANT RESTAURANT/TAVERN	04	CARL'S JR
200 W 500 SOUTH	D	0/0	c. 2000	CONCRETE BLOCK	OTHER/UNCLEAR STYLE	COMMERCIAL COURT	• •	ALBERTSON'S & OTHER BUSINESSES
210 W 500 SOUTH	D	1 0/0 1	c. 2000	) CONCRETE BLOCK STUCCO/PLASTER	OTHER/UNCLEAR STYLE	GROCERY DRIVE-IN RESTAURANT RESTAURANT/TAVERN	04	WENDY'S
510 S BRENTWOOD	В	1/0 1	c. 1955	REGULAR BRICK	EARLY RANCH (GEN.)	EARLY RANCH / SINGLE DWELLING	04	

#### **CENTER STREET**



79 E Center Street D



105 E Center Street B



117 E Center Street A



140 E Center Street B



141E Center Street A



146 E Center Street A



147 E Center Street



153 E Center Street B



156 E Center Street A



165 E Center Street A



170 E Center Street

(printout date:2004)

Address/ Property Nan	ne	Eval./ Ht	OutB N/C	Yr Bu		Materials	Styles	Plan (Type)/ Orig. Use	Survey Year RLS/ILS/Gen	Comments/ NR Status
79 E	CENTER	D	0/0	c.	1985	REGULAR BRICK	NEO-VICTORIAN	OTHER APT./HOTEL	04	SENIOR RESIDENTIAL LIVING
BOUNTIFUL	HOUSE		2			STUCCO/PLASTER		INSTITUTIONAL HOUSING	ì	
105 E	CENTER	В	0/1	c.	1925	ALUM./VINYL SIDING	PERIOD REVIVAL: OTHER COLONIAL REVIVAL		04	
			1					SINGLE DWELLING		
117 E	CENTER	Α	1/0	c.	1920	REGULAR BRICK	BUNGALOW PRAIRIE SCHOOL	BUNGALOW	04	
			1				TRAIRIE SCHOOL	SINGLE DWELLING		
140 E	CENTER	В	0/0	c.	1950	REGULAR BRICK	EARLY RANCH (GEN.)	EARLY RANCH WITH	04	
141 E	CENTER	A	1 0/1	c.	1900	DROP/NOVELTY SIDING	VICTORIAN ECLECTIC ENGLISH COTTAGE	SINGLE DWELLING CROSSWING	04	
			1.5				ENGLISH COTTAGE	SINGLE DWELLING		
146 E	CENTER	Α	0/1	c.	1915	SHINGLE SIDING REGULAR BRICK	BUNGALOW 20TH CENTURY: OTHER	BUNGALOW	04	NEW PORCH COLUMNS
			1.5			REGULAR BRICK	2011 CENTORT. OTHER	SINGLE DWELLING		
147 E	CENTER	A	0/0	c.	1900	DROP/NOVELTY SIDING	VICTORIAN ECLECTIC GREEK REVIVAL	CROSSWING	04	
153 E	CENTER	В	1.5 1/0 1	c.	1920	CLAPBOARD SIDING	BUNGALOW	SINGLE DWELLING BUNGALOW SINGLE DWELLING	04	REAR ADDITION
156 E	CENTER	A	0/0	c.	1940	REGULAR BRICK	MINIMAL TRADITIONAL	WWII-ERA COTTAGE	04	
			1					SINGLE DWELLING		
165 E	CENTER	A	0/1 1	c.	1915	REGULAR BRICK	BUNGALOW	BUNGALOW SINGLE DWELLING	04	HISTORIC ATTACHED GARAGE
170 E	CENTER	Α	0/1	c.	1915	REGULAR BRICK	BUNGALOW	BUNGALOW	04	
			1				ARTS & CRAFTS	SINGLE DWELLING		

<sup>?=</sup>approximate addressEvaluation Codes: A=eligible/architecturally significant B=eligible C=ineligible/altered D=ineligible/out of period U=undetermined/lack of info X=demolished



180 E Center Street A



181 E Center Street D



195 E Center Street B



222 E Center Street



227 E Center Street C



235 E Center Street A



236 E Center Street A



244 E Center Street



245 E Center Street B



260 E Center Street D



262 E Center Street D



265 E Center Street

Address/ Property Name		OutB	, ,	Materials	Styles	Plan (Type)/ Orig. Use	Survey Year Comments/ RLS/ILS/Gen NR Status
	Ht	N/C	Built				
180 E CENTER	Α	0/1 1	c. 1950	STRIATED BRICK	MINIMAL TRADITIONAL	WWII-ERA COTTAGE SINGLE DWELLING	04
181 E CENTER	D	0/0	c. 1965	REGULAR BRICK WOOD:OTHER/UNDEF	RANCH/RAMBLER (GEN.)	RANCH WITH GARAGE	04
		1		WOOD.OTTILINGTOLE		SINGLE DWELLING	
195 E CENTER	В	0/0	c. 1925	ALUM./VINYL SIDING BRICK:OTHER/UNDEF.	PERIOD REVIVAL: OTHER COLONIAL REVIVAL	BUNGALOW	04
		1		BROK. OTTER CHEEK.		SINGLE DWELLING	
222 E CENTER	A	0/1 1	c. 1945	ASBESTOS SIDING	MINIMAL TRADITIONAL	WWII-ERA COTTAGE SINGLE DWELLING	04
227 E CENTER	C	1/0 1	c. 1946	ALUM./VINYL SIDING	MINIMAL TRADITIONAL	WWII-ERA COTTAGE SINGLE DWELLING	04 NEW SIDING & WINDOWS
235 E CENTER	A	0/1 1	c. 1945	CLAPBOARD SIDING	MINIMAL TRADITIONAL	WWII-ERA COTTAGE SINGLE DWELLING	04
236 E CENTER	Α	0/1 1.5	c. 1940	REGULAR BRICK	ENGLISH COTTAGE	PERIOD COTTAGE SINGLE DWELLING	04
244 E CENTER	A	0/1	c. 1920	REGULAR BRICK	BUNGALOW	BUNGALOW	04
		1		STUCCO/PLASTER	PRAIRIE SCHOOL	SINGLE DWELLING	
245 E CENTER	В	0/1 1	c. 1946	REGULAR BRICK	MINIMAL TRADITIONAL	WWII-ERA COTTAGE SINGLE DWELLING	04
260 E CENTER	D	1/0 1	c. 1965	ROCK-FACED BRICK	RANCH/RAMBLER (GEN.)	OTHER LATE 20TH C. SINGLE DWELLING	04
262 E CENTER	D	1/0 1.5	c. 1980	REGULAR BRICK	NEO-VICTORIAN	OTHER LATE 20TH C. SINGLE DWELLING	04
265 E CENTER	A	0/1 1.5	c. 1955	STRIATED BRICK	EARLY RANCH (GEN.)	EARLY RANCH / SINGLE DWELLING	04



270-278 E Center Street



285 E Center Street B



295 E Center Street D



295 E Center Street



301 E Center Street B



320 E Center Street D



374 E Center Street



375 E Center Street



380 E Center Street B



385 E Center Street A



394 E Center Street A



403 E Center Street A

					Utan Sta	ne Historic Preservation C	njjice		
Address/ Property Name	e	Eval./	-	Yr.(s)	Materials	Styles	Plan (Type)/ Orig. Use	Survey Year RLS/ILS/Gen	Comments/ NR Status
		Ht	N/C	Built					
270 E	CENTER	D	0/0 1	c. 1990	ALUM./VINYL SIDING	LATE 20TH CENT:OTHER	DOUBLE HOUSE / MULTIPLE DWELLING	04	ADDRESS: 270-278 E
270 E	CENTER	X	0/ 1	c. 1934	CLAPBOARD SIDING	BUNGALOW	BUNGALOW RESIDENTIAL (GEN.)	04	PER GAR
285 E	CENTER	В	0/0 1	c. 1955	REGULAR BRICK	EARLY RANCH (GEN.)	EARLY RANCH WITH SINGLE DWELLING	04	GARAGE LATER ADDITION?
295 E	CENTER	D	0/0	c. 1980	WOOD:OTHER/UNDEF SHINGLE SIDING	LATE 20TH CENT:OTHER	OTHER RESIDENTIAL	04	OLD BLDG UNDER?
			2		STONE VENEER		SINGLE DWELLING		
301 E	CENTER	В	0/1 1	c. 1959	REGULAR BRICK	RANCH/RAMBLER (GEN.)	RANCH / RAMBLER SINGLE DWELLING	04	
320 E	CENTER	D	0/0 1	c. 1965	STRIATED BRICK	RANCH/RAMBLER (GEN.)	RANCH WITH GARAGE SINGLE DWELLING	04	
374 E	CENTER	В	0/1 1	c. 1940	CLAPBOARD SIDING	MINIMAL TRADITIONAL	WWII-ERA COTTAGE SINGLE DWELLING	04	
375 E	CENTER	A	0/1	c. 1940	STRIATED BRICK	ENGLISH COTTAGE ENGLISH TUDOR	PERIOD COTTAGE	04	ATTACHED GARAGE
			1			ENGLISH TODOK	SINGLE DWELLING		
380 E	CENTER	В	2/0 1	c. 1950	STRIATED BRICK	MINIMAL TRADITIONAL	WWII-ERA COTTAGE SINGLE DWELLING	04	
385 E	CENTER	A	0/1 1	c. 1935	REGULAR BRICK	ENGLISH COTTAGE	PERIOD COTTAGE SINGLE DWELLING	04	
394 E	CENTER	A	1/0	c. 1915	REGULAR BRICK	BUNGALOW PRAIRIE SCHOOL	BUNGALOW	04	
			1				SINGLE DWELLING		
403 E	CENTER	A	1/1 1	c. 1935	STRIATED BRICK	ENGLISH COTTAGE	PERIOD COTTAGE SINGLE DWELLING	04	

?=approximate addressEvaluation Codes: A=eligible/architecturally significant B=eligible C=ineligible/altered D=ineligible/out of period U=undetermined/lack of info X=demolished



410 E Center Street A



66 W Center Street B



92 W Center Street A



106-110 W Center Street



120 W Center Street



125 W Center Street B



130 W Center Street



135 W Center Street D



145 W Center Street B



150 W Center Street A



155 W Center Street B



160 W Center Street A

Address/	Eval./	OutB	Yı	r.(s)	Materials	Styles	Plan (Type)/ Orig. Use	Survey Year RLS/ILS/Gen	Comments/ NR Status
Property Name	Ht	N/C	B	uilt	Wiatti iais	Styles	origi osc		
410 E CENTER	A	0/0	C.	1940	STRIATED BRICK STUCCO/PLASTER	MINIMAL TRADITIONAL ENGLISH COTTAGE	WWII-ERA COTTAGE	04	
		1			DIOCONI ENDIENT		SINGLE DWELLING		
66 W CENTER	В	0/1 1	c.	1946	REGULAR BRICK	MINIMAL TRADITIONAL	PERIOD COTTAGE SINGLE DWELLING	04	
92 W CENTER	A	0/1 2.5	c.	1910	REGULAR BRICK	BUNGALOW	FOURSQUARE (BOX) SINGLE DWELLING	04	PROJECTING BAYS ON SIDE
106 W CENTER	D	0/0	c.	1980	WOOD:OTHER/UNDEF	LATE 20TH CENT:OTHER	COMM./INDUSTRIAL		ADDRESS: 106-110 W; WESTERN STATES TITLE
120 W CENTER	D	2 0/0 1	c.	1970	REGULAR BRICK	RANCH/RAMBLER (GEN.)	BUSINESS/OFFICE RANCH WITH GARAGE SINGLE DWELLING	04	NEWER ROOF
125 W CENTER	В	0/1	c.	1895	SHINGLE SIDING	QUEEN ANNE VICTORIAN ECLECTIC	CROSSWING	04	NEW DOOR, SIDING & ROOF
		1			REGULAR BRICK	VICTORIAN ECLECTIC	SINGLE DWELLING		
130 W CENTER	Α	0/1	c.	1900	REGULAR BRICK	VICTORIAN ECLECTIC BUNGALOW	RECTANGULAR BLOCK	04	HYBRID STYLE
		1					SINGLE DWELLING		
135 W CENTER	D	0/0 1	c.	1975	REGULAR BRICK	RANCH/RAMBLER (GEN.)	RANCH WITH GARAGE SINGLE DWELLING	04	
145 W CENTER	В	0/1	c.	1915	DROP/NOVELTY SIDING	G BUNGALOW	BUNGALOW	04	CRAFTSMAN
		1.5			REGULAR BRICK		SINGLE DWELLING		
150 W CENTER	A	0/1	c.	1925	REGULAR BRICK	PERIOD REVIVAL: OTHER COLONIAL REVIVAL	PERIOD COTTAGE	04	
		1				COLONIAL REVIVAL	SINGLE DWELLING		
155 W CENTER	В	1/1	c.	1945	REGULAR BRICK	PERIOD REVIVAL: OTHER COLONIAL REVIVAL	PERIOD COTTAGE	04	
160 W CENTER	A	1 0/1	c.	1925	REGULAR BRICK	BUNGALOW	SINGLE DWELLING BUNGALOW	04	
		1				COLONIAL REVIVAL	SINGLE DWELLING		

<sup>?=</sup>approximate addressEvaluation Codes: A=eligible/architecturally significant B=eligible C=ineligible/altered D=ineligible/out of period U=undetermined/lack of info X=demolished



165 W Center Street



168 W Center Street



169 W Center Street



174 W Center Street

**MAIN STREET** 



186 W Center Street



210 W Center Street X





215 W Center Street Α



23 N Main Street



2 N Main Street B



5 N Main Street B



10 N Main Street

Address/ Property Name		Eval./ Ht	OutB N/C	Yr Bu	` ,	Materials	Styles	Plan (Type)/ Orig. Use	Survey Year RLS/ILS/Gen	Comments/ NR Status
165 W (	CENTER	A	0/1 1	c.		SHINGLE SIDING REGULAR BRICK	BUNGALOW	BUNGALOW SINGLE DWELLING	04	
168 W (	CENTER	A	1/0	c.	1910	REGULAR BRICK	BUNGALOW	BUNGALOW SINGLE DWELLING	04	
169 W	CENTER	Α	0/1 1	c.	1950	REGULAR BRICK	MINIMAL TRADITIONAL	WWII-ERA COTTAGE SINGLE DWELLING	04	
174 W	CENTER	В	0/1 1	c.	1959	REGULAR BRICK	RANCH/RAMBLER (GEN.)	RANCH / RAMBLER SINGLE DWELLING	04	
186 W	CENTER	A	1/0 1	c.	1945	REGULAR BRICK	MINIMAL TRADITIONAL	WWII-ERA COTTAGE SINGLE DWELLING	04	
210 W	CENTER	X	0/0 1	c.	1945	BRICK:OTHER/UNDEF.	MINIMAL TRADITIONAL	WWII-ERA COTTAGE SINGLE DWELLING	04 1	DEMOLISHED 2004
215 W	CENTER	A	0/1 1	c.	1945	CLAPBOARD SIDING	MINIMAL TRADITIONAL	WWII-ERA COTTAGE SINGLE DWELLING	04	
2 N	MAIN	В	0/0	c.	1895	REGULAR BRICK VENEER: OTHER	MODERN: OTHER	1-PART BLOCK		HISTORIC FAÇADE ALTERATIONS?; NOW BOOK GARDEN
			1					BUSINESS/OFFICE		
5 N	MAIN	В	0/0	c.	1959	REGULAR BRICK	MODERN: OTHER	ENFRAMED WINDOW	04	NOW ZION'S BANK
			1					FINANCIAL INST.		
10 N	MAIN	В	0/0 1	c.	1910	REGULAR BRICK	VICTORIAN: OTHER	1-PART BLOCK BUSINESS/OFFICE	04	NOW CLASSY CHASSIS
23 N	MAIN	С	0/0 1	c.	1950	REGULAR BRICK	OTHER/UNCLEAR STYLE	1-PART BLOCK SPECIALTY STORE	04	NOW GLW FORMAL AFFAIR

<sup>?=</sup>approximate addressEvaluation Codes: A=eligible/architecturally significant B=eligible C=ineligible/altered D=ineligible/out of period U=undetermined/lack of info X=demolished



37 N Main Street



43-45 N Main Street C



43-67 N Main Street (rear view)



55 N Main Street C



67 N Main Street C



70 N Main Street D



85 N Main Street B



90 N Main Street D



95 N Main Street D



107 N Main Street C



115 N Main Street D



131 N Main Street B

						Ciun Sii	ne misioric reservation c			
Address/		Eval./	OutB	Yr	r.(s)	Madadala	Styles	Plan (Type)/ Orig. Use	Survey Year RLS/ILS/Gen	Comments/ NR Status
Property Nan	ne	Ht	N/C	Βι	ıilt	Materials	Styles	Orig. Use	KLS/ILS/Gen	1 TAX Status
		***	100		****					
27 N	MAIN	В	0/0	c	1050	ROMAN BRICK	OTHER/UNCLEAR STYLE	1-PART BLOCK	04	NOW DESIGNER'S TOUCH
37 19	IVICALIA	Ь	1	v.	1,557	ROWEN BIGCK	OTTIBLE OF OLDER MEDITIBLE	BUSINESS/OFFICE	•	
			•							
12 N	MAIN	С	0/0	c	1945	REGULAR BRICK	OTHER/UNCLEAR STYLE	1-PART BLOCK	04	NOW BARTON'S SHOES; ADDRESS
75 1	IVII XIII V	Č	0,0	٧.	17.13	TOO O DE THE DICTOR	011111101101111111111111111111111111111			43-45
								BUSINESS/OFFICE		
55 N	MAIN	С	1 0/0	c	1940	STONE VENEER	OTHER/UNCLEAR STYLE	1-PART BLOCK	04	NOW YUAN CHEN RESTAURANT
33 14	WI III	C	010	v.	17.0		011111111111111111111111111111111111111			& PHOTOGRAPHY SHOP
			1					BUSINESS/OFFICE		
65 N	MAIN	C	0/0	c.	1920	REGULAR BRICK	OTHER/UNCLEAR STYLE	1-PART BLOCK	04	DIANE'S SALON
			1					BUSINESS/OFFICE		
70 N	MAIN	D	0/0	c.	1990	REGULAR BRICK	NEO-CLASSICAL REVIVAL	COMM./INDUSTRIAL	04	ATTACHED TO 90 N
						STUCCO/PLASTER				
			2					BUSINESS/OFFICE		
85 N	MAIN	В	0/0	c.	1900	WOOD:OTHER/UNDEF	NEOCLASSICAL	2-PART BLOCK	04	NEW FAÇADE; WIGHT HOUSE WOMEN'S APPAREL
			1					BUSINESS/OFFICE		WOMEN'S APPAREL
			1					DOSINESS/OFFICE		
00 N	MAIN	D	0/0	^	1000	REGULAR BRICK	NEO-ECLECTIC: OTHER	2-PART BLOCK	04	ATTACHED TO 70 N
90 N	MAIN	D	0/0	C.	1990	STUCCO/PLASTER	NEO-LELECTIC. OTTLER	2-17IKI DEOOK	0.	
			2			STOCCO/I ENDIER		BUSINESS/OFFICE		
			_							
95 N	MAIN	D	0/0	c.	1985	REGULAR BRICK	NEO-COLONIAL	2-PART BLOCK	04	RECEPTION CENTER
,,,,,,,,,,,,,,,,,,,,,,,,,,,,,,,,,,,,,,,		_	.,.	••		WOOD:OTHER/UNDEF				
			2					BUSINESS/OFFICE		
107 N	MAIN	C	0/0	c.	1910	REGULAR BRICK	VICTORIAN: OTHER	1-PART BLOCK	04	NOW ALLIED FURNISHING &
										PRINTING
			2					BUSINESS/OFFICE		
115 N	MAIN	D	0/0	c.	1980	WOOD:OTHER/UNDEF	OTHER/UNCLEAR STYLE	1-PART BLOCK	04	
			1					BUSINESS/OFFICE		
131 N	MAIN	В	0/0	c.	1959	ROMAN BRICK	OTHER/UNCLEAR STYLE	1-PART BLOCK	04	NOW SURFACE & THE BIRD'S
	**					CONCRETE BLOCK				
			1					BUSINESS/OFFICE		

<sup>?=</sup>approximate addressEvaluation Codes: A=eligible/architecturally significant B=eligible C=ineligible/altered D=ineligible/out of period U=undetermined/lack of info X=demolished



145 N Main Street D



150 N Main Street D



161 N Main Street A



195 N Main Street A



195 N Main Street (rear)



206 N Main Street A



206 N Main Street (side)



220 N Main Street



225 N Main Street D



246 N Main Street B



280 N Main Street D



295 N Main Street B

Address/ Property Name	Eval./ Ht	OutB N/C	Yr.(s Built	Materials	Styles	Plan (Type)/ Orig. Use	Survey Year RLS/ILS/Ger	Comments/ NR Status
145 N MAIN	D	0/0	c. 19	80 REGULAR BRICK CONCRETE BLOCK	MODERN: OTHER	OTHER	04	FARMER'S INSURANCE; INTERESTING MODERN BUILDING
		2		001,010101010		BUSINESS/OFFICE		
150 N MAIN	D	0/0 2	c. 19	90 CONCRETE: OTHER	OTHER/UNCLEAR STYLE	COMMERCIAL COURT BUSINESS/OFFICE	04	ADDRESS ALSO 130-190 N
161 N MAIN	Α	0/0	c. 19	35 REGULAR BRICK	PERIOD REVIVAL: OTHER	PERIOD COTTAGE	04	NOW AN OFFICE
		1			COLONIAL REVIVAL	SINGLE DWELLING		
195 N MAIN	Α	0/1	c. 19	35 REGULAR BRICK	ENGLISH TUDOR	WALK-UP APT.	04	9 UNITS; INTERESTING ADDITION ON REAR
		2				SINGLE DWELLING		ON REAR
206 N MAIN	A	0/0	c. 18	90 REGULAR BRICK	VICTORIAN: OTHER	1-PART BLOCK	04	
LEWIS HOTEL/SALOON		1.5		STUCCO/PLASTER		RESTAURANT/TAVERN	86	
220 N MAIN	В	0/0	c. 19	959 REGULAR BRICK	MODERN: OTHER	1-PART BLOCK	04	NOW BROOKS FABRICS
		1				BUSINESS/OFFICE		
225 N MAIN	D	0/0	c. 19	990 STUCCO/PLASTER	OTHER/UNCLEAR STYLE	1-PART BLOCK	04	NOW KENNADIE-CHRISTIAN MOTORS; ALSO ALLSTATE
		1				BUSINESS/OFFICE		
246 N MAIN	В	0/0	c. 19	930 REGULAR BRICK	PERIOD REVIVAL: OTHER COLONIAL REVIVAL	PERIOD COTTAGE	04	NOW DENTIST OFFICE
ARBUCKLE/TORNEY HOUSE		1			COLONIAL REVIVAL	SINGLE DWELLING	86	
280 N MAIN	D	0/0 2	c. 19	990 CONCRETE BLOCK	OTHER/UNCLEAR STYLE	COMM./INDUSTRIAL MEDICAL BUSINESS/OFC	04	IHC HEALTH CENTER
295 N MAIN UNION MORTUARY	В	0/0 2	19	939 STUCCO/PLASTER	SPANISH COLONIAL REV	IVAL MORTUARY	OTHER 04 99	

<sup>?=</sup>approximate addressEvaluation Codes: A=eligible/architecturally significant B=eligible C=ineligible/altered D=ineligible/out of period U=undetermined/lack of info X=demolished



305 N Main Street



305 N Main Street (garage)



305 N Main Street (outbuilding)



343 N Main Street D



359 N Main Street D



365 N Main Street A



375 N Main Street C



390 N Main Street D



390 N Main Street (alternate view)



399 N Main Street B



406 N Main Street D



407 N Main Street A

Address/ Property Name	Eval./ Ht	OutB N/C	Yr Bu	` '	Materials	Styles	Plan (Type)/ Orig. Use	Survey Year RLS/ILS/Gen	
305 N MAIN	A	0/2	c.	1893	REGULAR BRICK	VICTORIAN ECLECTIC BUNGALOW	CROSSWING		ROCK-FACED BLOCK GARAGE & BRICK SMOKEHOUSE REAR; 2004 REHAB FOR RESTAURANT
JAMES AND ALICE SMEDLEY		1.5	<b>c</b> . 1	1915			SINGLE DWELLING	93	
343 N MAIN	D	0/0	c.	1990	CONCRETE BLOCK STUCCO/PLASTER	OTHER/UNCLEAR STYLE	SERVICE BAY/BUSINESS	04	NOVUS WINDSHIELD REPAIR
		1					BUSINESS/OFFICE		
359 N MAIN	D	0/0	c.	1970	CONCRETE BLOCK	OTHER/UNCLEAR STYLE	1-PART BLOCK	04	SOMMER'S TV SALES
		1				MANSARD	BUSINESS/OFFICE		
365 N MAIN	A	0/0	c.	1950	REGULAR BRICK	OTHER/UNCLEAR STYLE	2-PART BLOCK	04	BOUNTIFUL MUSIC
		2			CONCRETE BLOCK		SPECIALTY STORE		
375 N MAIN	С	0/0	c.	1950	CONCRETE BLOCK	OTHER/UNCLEAR STYLE	1-PART BLOCK	04	NOW MARCELLO'S RESTAURANT
		1			REGULAR BRICK		BUSINESS/OFFICE		
390 N MAIN	D	0/0 2	c.	1990	REGULAR BRICK	MODERN: OTHER	COMM./INDUSTRIAL MEDICAL BUSINESS/OFC	* *	IHC & MISC MEDICAL OFFICES
399 N MAIN	В	0/0	c.	1925	DROP/NOVELTY SIDING	20TH CENTURY: OTHER	OTHER RESIDENTIAL	04	NOW BOUNTIFUL ANTIQUES
		1					SINGLE DWELLING		
406 N MAIN	D	0/0	c.	1965	STONE VENEER	MODERN: OTHER	1-PART BLOCK	04	GREAT MODERN BUILDING
		1.5			CONCRETE BLOCK		BUSINESS/OFFICE		
407 N MAIN	A	0/1	c.	1930	STRIATED BRICK	PERIOD REVIVAL: OTHER	PERIOD COTTAGE	04	
		1.5				MINIMAL TRADITIONAL	SINGLE DWELLING		



415 N Main Street B



? 10 S Main Street (obelisk & fountain)



20 S Main Street D



55 S Main Street A



55 S Main Street (side)



55 S Main Street (wing)



55 S Main Street (rear)



66-68 S Main Street B



80 S Main Street D



84 S Main Street C



90-96 S Main Street



105-111 S Main Street C

Address/ Property Name	Eval./	OutB	Y	r.(s)	Materials	Styles	Plan (Type)/ Orig. Use	Survey Year RLS/ILS/Gen	Comments/ NR Status
Troperty Name	Ht	N/C	B	uilt		•			
415 N MAIN	В	0/1 1	c.	1925	REGULAR BRICK	BUNGALOW	BUNGALOW SINGLE DWELLING	04	NOW OFFICE
? 10 S MAIN	D	0/0	c.	2000	STONE:OTHER/UNDEF.	NOT APPLICABLE	OTHER/UNDEFINED MONUMENT/MARKER	04	OBELISK & FOUNTAIN
20 S MAIN BOUNTIFUL POST OFFICE	D	0/0 1	c.	2000	FORMED CONCRETE	NEO-ECLECTIC: OTHER	OTHER POST OFFICE	04 90	
55 S MAIN	A	0/0		1857	REGULAR BRICK STUCCO/PLASTER	GREEK REVIVAL	OTHER LATE 20TH C.	04	NEWER ADDITION ON REAR; ADDRESS IN FILE: MAIN &
BOUNTIFUL TABERNACLE				1863	STOCCO/FLASTER		RELIGIOUS FACILITY		NR
66 S MAIN	В	0/0	c.	1900	REGULAR BRICK STUCCO/PLASTER	VICTORIAN: OTHER	2-PART BLOCK	04	ILS: 66-68 SOUTH MAIN STREET; NOW BOUNTIFUL ARCHERY
STAHLE THEATRE BUILDING		2			STONE VENEER		BUSINESS/OFFICE	90	
80 S MAIN	D	0/0	c.	1965	ROMAN BRICK CONCRETE BLOCK	OTHER/UNCLEAR STYLE	1-PART BLOCK	04	NOW TECH CONNECT
		1					BUSINESS/OFFICE		
84 S MAIN	C	0/0	c.	1900	STONE:OTHER/UNDEF.	OTHER/UNCLEAR STYLE	2-PART BLOCK	04 90	
SUSIE STAHLE BUILDING		2					BUSINESS/OFFICE		
96 S MAIN	С	0/0	c.	1900	STONE VENEER	OTHER/UNCLEAR STYLE	2-PART BLOCK	04 90	ADDRESS: 90-96 S; c. 1930 ADDITION IN REAR; HISTORIC
DAVIS COUNTY CLIPPER BUI	LDING	2			ALUM./VINYL SIDING REGULAR BRICK		BUSINESS/OFFICE		FAÇADE ALTERATIONS?
105 S MAIN	C	0/0	c.	1900	STONE:OTHER/UNDEF.	LATE 20TH CENT:OTHER	2-PART BLOCK	04	NOW PAT'S DANCEWEAR; ADDRESS 105-111
		1			STUCCO/PLASTER		BUSINESS/OFFICE		

<sup>?=</sup>approximate addressEvaluation Codes: A=eligible/architecturally significant B=eligible C=ineligible/altered D=ineligible/out of period U=undetermined/lack of info X=demolished



108 S Main Street B



125 S Main Street C



140 S Main Street B



145 S Main Street C



158 S Main Street C



163-165 S Main Street B



170 S Main Street C



185 S Main Street C



185 S Main Street (rear)



190 S Main Street A



190 S Main Street (rear)



195-197 S Main Street B

Address/ Property Name	Eval./	OutB N/C		r.(s) uilt	Materials	Styles	Plan (Type)/ Orig. Use	Survey Year RLS/ILS/Gen	
108 S MAIN	В	0/0	c.	1872	STUCCO/PLASTER	GEORGIAN	HALL-PARLOR		NOW WHISPERWOOD DÉCOR; NEWER WINDOWS?
FARNHAM, CAROLINE, HOUSI	Ξ	1					SINGLE DWELLING	93	
125 S MAIN	C	0/0	c.	1959	STUCCO/PLASTER	OTHER/UNCLEAR STYLE	1-PART BLOCK		NOW HAIR STATION BEAUTY SALON
		1					BUSINESS/OFFICE		
140 S MAIN	В	0/0	c.	1945	REGULAR BRICK	OTHER/UNCLEAR STYLE	1-PART BLOCK	04	NEWER FAÇADE
		1		STUCCO/PLASTER		BUSINESS/OFFICE			
145 S MAIN	С	0/0	c.	1925	5 REGULAR BRICK	OTHER/UNCLEAR STYLE	1-PART BLOCK	04	
		1.5		STUCCO/PLASTER		BUSINESS/OFFICE			
158 S MAIN	В	0/0	c.	1945	REGULAR BRICK	OTHER/UNCLEAR STYLE	1-PART BLOCK	04	ATTACHED TO 140 S
		1			STUCCO/PLASTER		SPECIALTY STORE		
163 S MAIN	В	0/0 2	c.	1939	STUCCO/PLASTER	ART DECO	2-PART BLOCK BUSINESS/OFFICE	04	ADDRESS: 163-165 S
170 S MAIN	C	0/0	c.	1950	REGULAR BRICK	OTHER/UNCLEAR STYLE	1-PART BLOCK	04	NEWER FACADE
		1		STUCCO/PLASTER	STUCCO/PLASTER		BUSINESS/OFFICE		
185 S MAIN	С	0/1	c.	1930	REGULAR BRICK	OTHER/UNCLEAR STYLE	1-PART BLOCK		CARR'S STATIONERY; OLD HOUSE IN REAR?
		1					THEATER		IN REAR!
190 S MAIN	A	0/3		1919	REGULAR BRICK	20TH CENTURY: OTHER	1-PART BLOCK		HISTORIC FRAME & METAL LUMBER SHEDS IN REAR
BOUNTIFUL LUMBER		1			MULTI-COLOR BRICK		BUSINESS/OFFICE		EUNDER GILDO II VICER
195 S MAIN	В	0/0	c.	1940	STUCCO/PLASTER	ART DECO	1-PART BLOCK		ADDRESS: 195-197 S; NOW STARK JEWELERS
		1					THEATER		

<sup>?=</sup>approximate addressEvaluation Codes: A=eligible/architecturally significant B=eligible C=ineligible/altered D=ineligible/out of period U=undetermined/lack of info X=demolished



207 S Main Street D



230 S Main Street D



265 S Main Street D



270-280 S Main Street D



290 S Main Street D



295 S Main Street C



310 S Main Street A



319 S Main Street D



359 S Main Street



385 S Main Street A



390 S Main Street D



401 S Main Street B

					Ciun Si	ate Mistoric x reservation e	,,,,,,,,,,,		
Address/ Property Nam		Eval./	OutB	Yr.(s)	Materials	Styles	Plan (Type)/ Orig. Use	Survey Year RLS/ILS/Gen	
1 Toporty 1 min	•	Ht	N/C	Built		•			
207 S	MAIN	D	0/0	c. 1995	STUCCO/PLASTER STONE VENEER	NEO-ECLECTIC: OTHER	OTHER	04	FIRST NATIONAL BANK
230 S	MAIN	D	1 0/0 1	c. 1990	REGULAR BRICK	NEO-ECLECTIC: OTHER	FINANCIAL INST. OTHER FINANCIAL INST.	04	WELLS FARGO BANK
237 S	MAIN	A	0/	c. 1940	REGULAR BRICK BRICK:OTHER/UNDEF.	COLONIAL REVIVAL OTHER/UNCLEAR STYLE	WALK-UP APT. RESIDENTIAL (GEN.)	04	СОМ
265 S	MAIN	D	0/0	c. 2000	STUCCO/PLASTER CONCRETE BLOCK	OTHER/UNCLEAR STYLE	COMM./INDUSTRIAL	04	ALPHAGRAPHICS
270 S	MAIN	D	1 0/0	c. 197:	REGULAR BRICK	MANSARD	BUSINESS/OFFICE COMMERCIAL COURT		ATTACHED TO 290 S; ADDRESS 270-280
290 S	MAIN	D	2 0/0	c. 1970	SHINGLE SIDING  REGULAR BRICK	MANSARD	BUSINESS/OFFICE 1-PART BLOCK		DUNCAN LIGHTING; LARGE REAR ADDITION; ATTACHED TO 270 S
295 S	MAIN	С	2 0/0 1	c. 1959	SHINGLE SIDING  WOOD:OTHER/UNDEF	OTHER/UNCLEAR STYLE	BUSINESS/OFFICE SERVICE STATION SERVICE STATION	04	NOW BOUNTIFUL RV
310 S	MAIN	A	0/0 1	c. 195	5 CONCRETE BLOCK	POST-WAR MODERN	SERVICE STATION SERVICE STATION	04	NOW K & J AUTO
319 S	MAIN	D	0/0	c. 199	5 REGULAR BRICK	NEO-COLONIAL	COMM./INDUSTRIAL	04	WASHINGTON MUTUAL
359 S	MAIN	В	1 0/0	c. 193	REGULAR BRICK	OTHER/UNCLEAR STYLE	FINANCIAL INST. 1-PART BLOCK	04	NEWER FAÇADE; NOW FULLER PAINT
			1	c. 1960	ROMAN BRICK		BUSINESS/OFFICE		
385 S	MAIN	A	0/0 1	c. 195	5 CONCRETE BLOCK	MODERN: OTHER	SERVICE STATION SERVICE STATION	04	NOW CARL'S FINE CARS
390 S	MAIN	D	0/0 2	c. 199	5 REGULAR BRICK	MODERN: OTHER	COMM./INDUSTRIAL FINANCIAL INST.	04	DESERET FIRST CREDIT UNION
401 S	MAIN	В	0/0	c. 195	5 STRIATED BRICK CONCRETE BLOCK	OTHER/UNCLEAR STYLE	1-PART BLOCK	04	RAY'S SHOE REPAIR
			1				BUSINESS/OFFICE		

?=approximate addressEvaluation Codes: A=eligible/architecturally significant B=eligible C=ineligible/altered D=ineligible/out of period U=undetermined/lack of info X=demolished



405-409 S Main Street



406 S Main Street D



431-451 S Main Street C



458 S Main Street B



463 S Main Street D



470 S Main Street B



498 S Main Street D



505 S Main Street



506 S Main Street D



535 S Main Street D

Our But Historic Freservation Office										
Address/ Property Name		Eval./	OutB	Yr	:.(s)	Materials	Styles	Plan (Type)/ Orig. Use	Survey Year RLS/ILS/Gen	
		Ht	N/C	Bu	ıilt	Materials	Styles	Orig. Cac		- · - · · · · · · · · · · · · · · · · ·
405 S	MAIN	В	0/0	c.	1950	STRIATED BRICK	OTHER/UNCLEAR STYLE	1-PART BLOCK	04	ADDRESS 405-409
			1			CONCRETE BLOCK		BUSINESS/OFFICE		
406 S MAIN	MAIN	D	0/0	<b>c</b> . :	1990	90 STUCCO/PLASTER	NEO-ECLECTIC: OTHER	OTHER	04	MARIE CALLENDER'S
		1			REGULAR BRICK		RESTAURANT/TAVERN			
431 S	MAIN	С	0/0 1	c.	1950	REGULAR BRICK	NEO-CLASSICAL REVIVAL	1-PART BLOCK BUSINESS/OFFICE	04	NEW FAÇADE
458 S	MAIN	В	0/0	c.	1930	CONCRETE BLOCK	OTHER/UNCLEAR STYLE	1-PART BLOCK		COLD STORAGE; NOW HARDY & CO.
						REGULAR BRICK				CO.
			1			REGULAR BRICK		BUSINESS/OFFICE		
463 S	MAIN	D	0/0 1	c.	1990	REGULAR BRICK	OTHER/UNCLEAR STYLE	COMMERCIAL COURT BUSINESS/OFFICE	04	CORNER COURT
470 S	MAIN	В	0/0	c.	1910	REGULAR BRICK	20TH CENTURY: OTHER	1-PART BLOCK		NOW SKIP HUNTRESS PHOTOGRAPHY
			1			STUCCO/PLASTER		BUSINESS/OFFICE		
498 S	MAIN	D	0/0 1	c.	1990	STUCCO/PLASTER	OTHER/UNCLEAR STYLE	OTHER RESTAURANT/TAVERN	04	EINSTEIN'S BAGELS
505 S	MAIN	Α	0/0	c.	1890	REGULAR BRICK	VICTORIAN ECLECTIC PERIOD REVIVAL: OTHER	OTHER RESIDENTIAL	04	1938 ADDITION
SESSIONS, ES	STHER MAYBE, H	OUSE	2		1938			SINGLE DWELLING	93	
506 S	MAIN	D	0/0	c.	1980	STUCCO/PLASTER	MODERN: OTHER	2-PART BLOCK	04	AMERICAN PLAZA
			2			GLAZED CURTAIN WA	ساه	BUSINESS/OFFICE		
535 S	MAIN	D	0/0 2	c.	2000	REGULAR BRICK	NEO-ECLECTIC: OTHER	SUPERMARKET SPECIALTY STORE	04	RITE AID & OTHER BUSINESSES

<sup>?=</sup>approximate addressEvaluation Codes: A=eligible/architecturally significant B=eligible C=ineligible/altered D=ineligible/out of period U=undetermined/lack of info X=demolished

#### **ERRATA**



240 N 100 West B



244 N 100 West B



268 N 100 West A



388-390 N 100 West B



388-390 N 100 West (83-95 W 400 North)



55 S 400 East D