

BOUNTIFUL CITY

JOINT PLANNING COMMISSION AND CITY COUNCIL

Tuesday, March 14, 2023 6:00 p.m.

NOTICE IS HEREBY GIVEN that the Bountiful City Planning Commission will hold a meeting in the Council Chambers, Bountiful City Hall, 795 South Main, Bountiful, Utah, 84010, at the time and on the date given above. The public is invited. Persons who are disabled as defined by the American with Disabilities Act may request an accommodation by contacting the Bountiful Planning Office at 298-6190. Notification at least 24 hours prior to the meeting would be appreciated.

- 1. Welcome
- 2. Joint Work Session with Planning Commission and City Council to discuss the General Plan Update.

City Council + Planning Commission Staff Report

Subject: Comprehensive General Plan Update

Author: Francisco Astorga, AICP, Planning Director

Date: March 14, 2022



Background

The City is working with Logan Simpson Design, a planning consultant, to update the City's current Comprehensive General Plan. This joint work session discussion is intended to provide an update to the City Council and the Planning Commission.

Analysis

Bountiful by Design, Bountiful's General Plan Update Process led by the steering committee, is in the midst of creating districts (areas), identifying focal points and community assets, finetuning place types, and drafting a future land use map. Attached to this report is a DRAFT of the districts and corresponding place types appropriate to each. There is also a DRAFT of the future land use map. This a working document of the steering committee and is still being discussed/amended.

This joint work session will provide an update on key milestones, deliverables met, and present upcoming next steps in the General Planning process. It will also outline opportunities for further outreach. The tentative meeting agenda includes the following:

- 1. Project Update: timeline and overall process
- 2. Public engagement to date and planned workshop series
- 3. Steering committee process
- 4. Vision / opportunities
- 5. District / land use strategy
- 6. Draft future land use map

Department Review

The Planning Department is assisting the consultant. The Planning Director is the project manager for the Comprehensive General Plan Update.

Significant Impacts

None.

Recommendation

None. This is the third joint work-session acting as an update to the Council and the Commission.

Attachments

Draft districts, place types, land use map. A presentation will be presented by the consultant at the meeting.

Districts

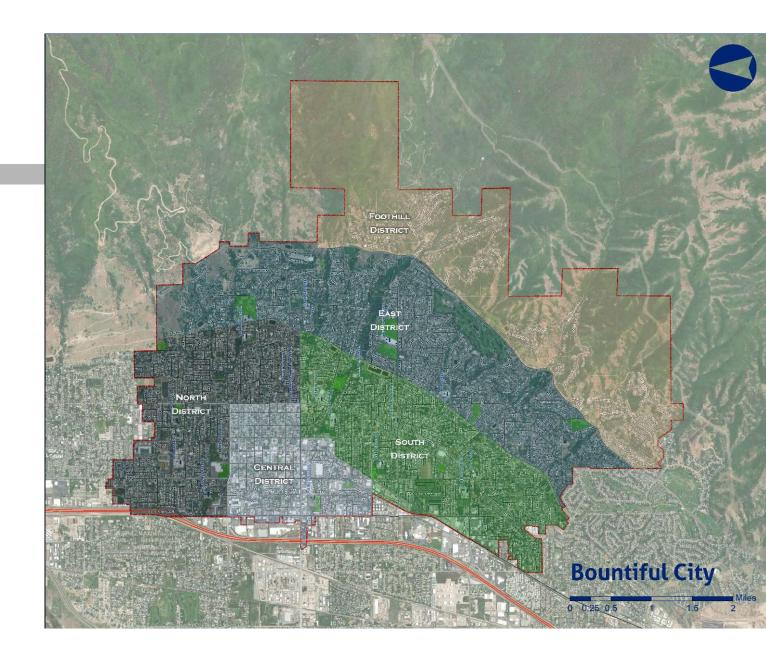




North District

Central District

South District



March 14, 2023 Bountiful City Planning Commission Page 2 of Page 10

Place Types





Foothill Residential











Community Commer<u>cia</u>l



Corridor



Parks, Open Space and Civic Uses

Neighborhood Residential Neighborhood Mixed Residential

Transit Ready Development

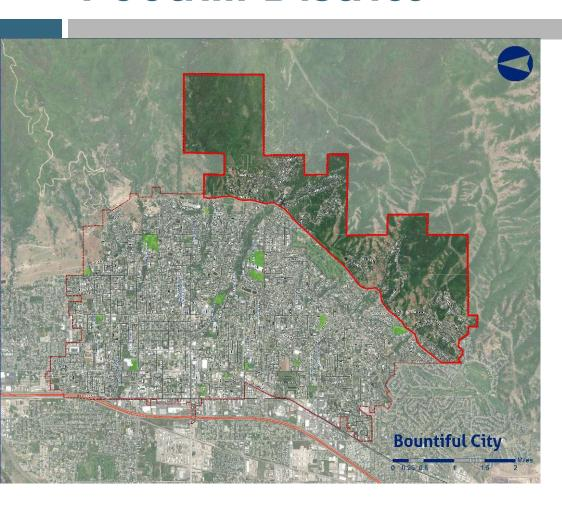
Neighborhood Center

Commercial

Downtown

March 14, 2023 Bountiful City Planning Commission Page 3 of Page 10

Foothill District

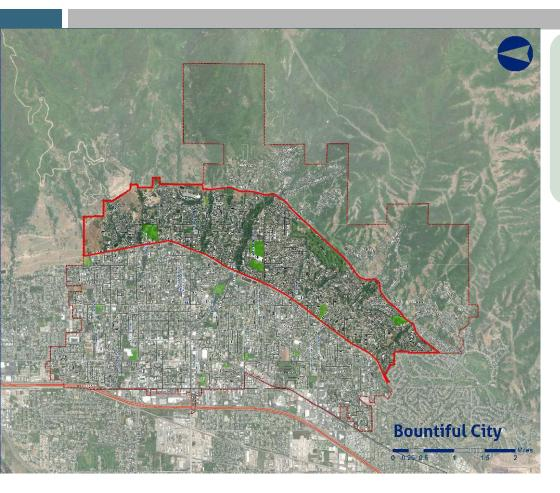




Parks, Open Space and Civic Uses

Foothill Residential

East District







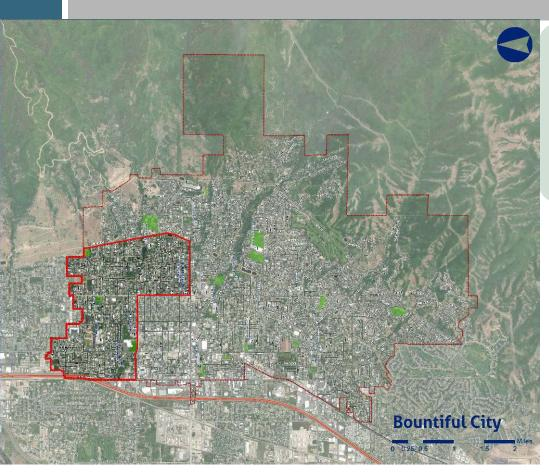




Parks, Open Space and Civic Uses Foothill Residential

Neighborhood Residential Neighborhood Mixed Residential

North District















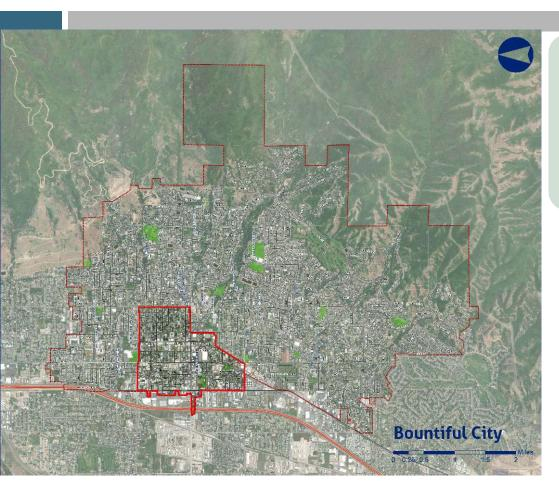
Parks, Open Space and Civic Uses

Neighborhood Residential Residential

Neighborhood Center

Community Commercial Commercial Corridor

Central District















Parks, Open Space and Civic Uses

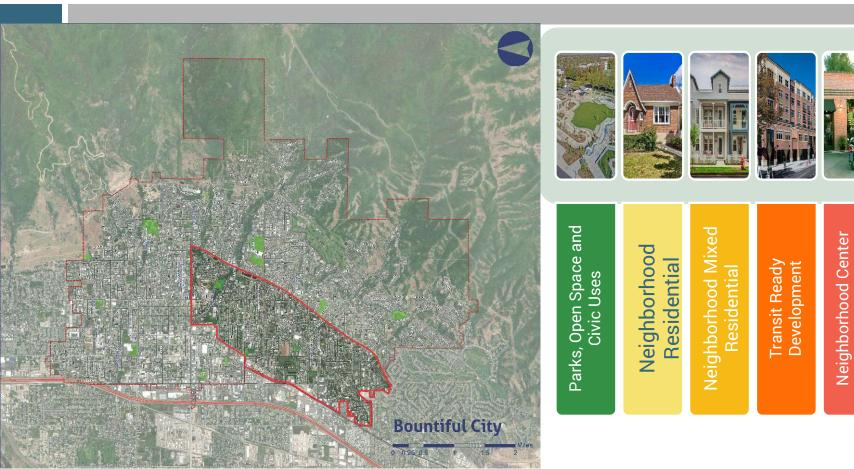
Neighborhood Mixe Residential

Transit Ready Development

Community Commercial Commercial Corridor

Downtown

South District

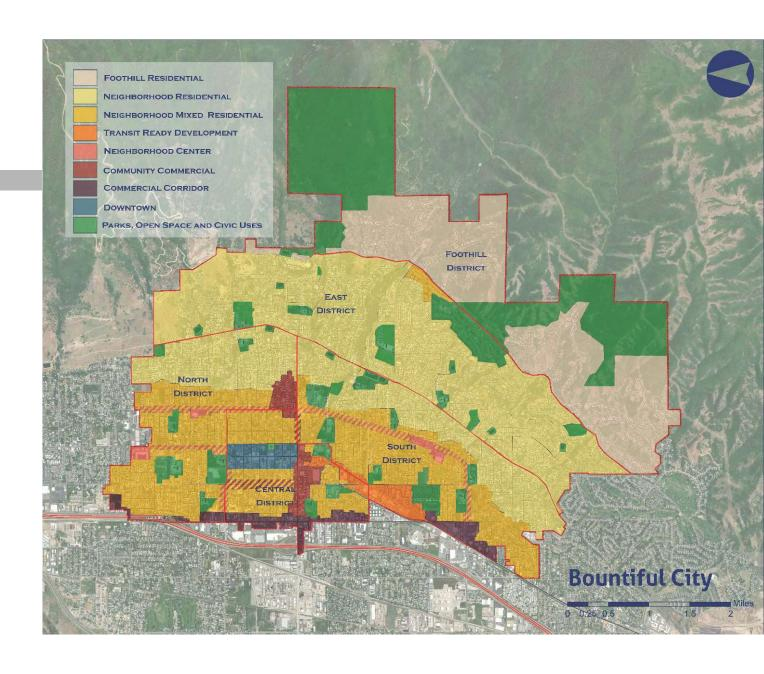


Community Commercial

Commercial Corridor

March 14, 2023 Bountiful City Planning Commission

Draft Future Land Use Map



Next Steps



Next Steering Committee Meetings April 26 & June 7



Joint Session March 14th



Public Workshops March 27, April 17 & 18